### **Appendix E Traffic Safety Data**

1: Crashes 2016–20

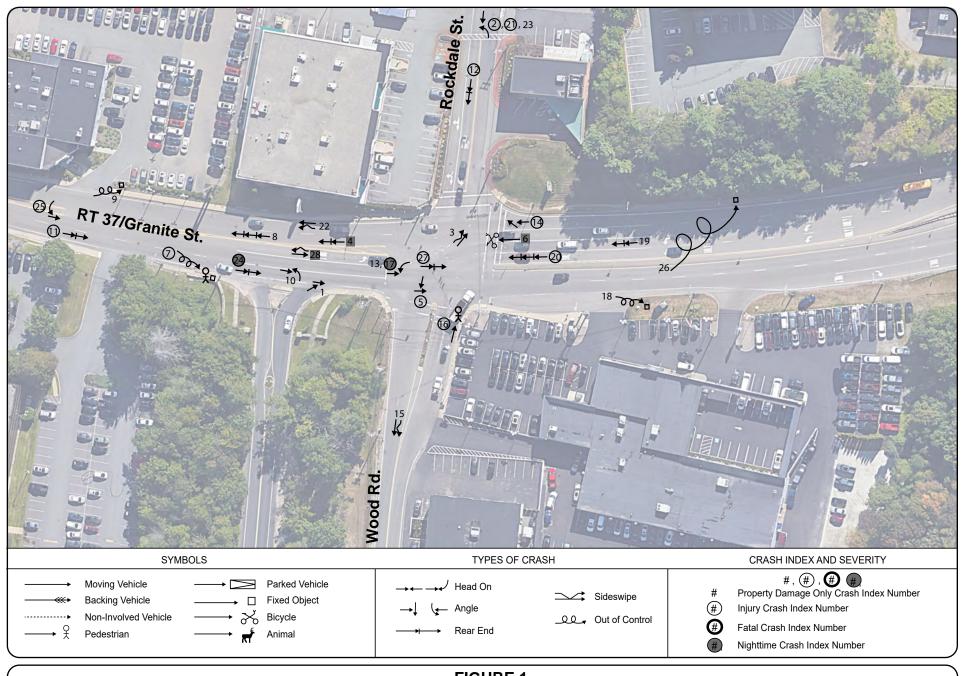




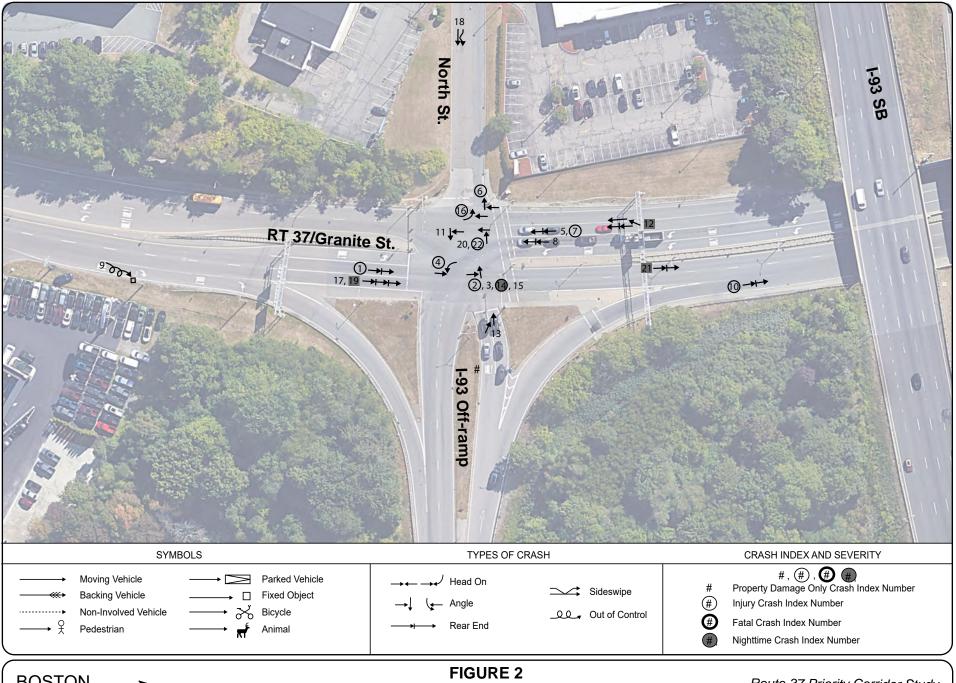
FIGURE 1
Collision Diagram: RT 37/Granite St. at
Rockdale St. and Wood Rd.
Police Crash Reports 2016-20

## Route 37 at Wood Rd./Rockdale St Crash Data Lookup MassDOT Crash Data 2016-2020 Road Surface Ambient Light

								Road Surface	Ambient Light	Weather			
Index	Crash Date I	Day Time	Peak Hour	# Veh	# Injured	d Crash Severity	Manner of Collision	Conditions	Conditions	Conditions	Vehicle Actions Prior Crash Slowing or stopped in traffic /	Most Harmful Event Collision with motor	<b>Driver Contributing Code</b> No improper driving / Inattention
1	2016-06-20	Mon 2:59 PM		2	2	0 Property damage only	Angle	Dry	Daylight	Clear	Turning right	vehicle in traffic	/ Failed to yield right of way
2	2016-08-29	Mon 4:41 PM		2	2	1 Non-fatal injury	Angle	Dry	Daylight	Clear	Turning left / Not reported	Collision with motor vehicle in traffic	Failed to yield right of way / No improper driving
							Sideswipe, same					Collision with other	No improper driving / Failure to keep in proper lane or running
3	2017-01-04	Wed 1:12 PM		2	2	0 Property damage only	direction	Dry	Daylight	Cloudy	Turning left Travelling straight ahead /	movable object Collision with motor	off road
4	2017-03-01	Wed 7:05 AM		2	2	0 Property damage only	Rear-end	Dry	Dawn	Cloudy	Slowing or stopped in traffic	vehicle in traffic	Inattention / No improper driving No improper driving / Failed to
5	2017-04-12	Wed 10:22 AM		2	2	1 Non-fatal injury	Angle	Dry	Daylight	Clear	Travelling straight ahead	Collision with motor vehicle in traffic	yield right of way / Other improper action
6	2017-05-16	Tue 10:07 PM		1		0 Property damage only	Angle	Dry	Dark - lighted roadway	Clear	Travelling straight ahead	Collision with other movable object	No improper driving
Ü	2017-00-10	10.07 1 W		·		o i roporty damage omy	Alligio	ыу	Bark - lighted roadway	Olcai	Travelling straight ahead		Other improper action / Failure to keep in proper lane or running
7	2017-05-19	Fri 11:05 AM		1		1 Non-fatal injury	Single vehicle crash	Dry	Daylight	Clear	Travelling straight ahead Travelling straight ahead /	Collision with utility pole Collision with motor	off road
8	2017-06-26	Mon 2:55 PM		3	3	0 Property damage only	Rear-end	Dry	Daylight	Clear	Slowing or stopped in traffic	vehicle in traffic	Inattention / No improper driving
_								_			Entering traffic lane /	Collision with light pole	No improper driving / Unknown /
9	2017-07-10	Mon 5:22 PM		2	<u>2</u>	0 Property damage only	Single vehicle crash	Dry	Daylight	Clear	Travelling straight ahead Turning left / Travelling	or other post/support Collision with motor	Failed to yield right of way
10	2017-07-17	Mon 12:59 PM		2	2	0 Property damage only	Angle	Dry	Daylight	Clear	straight ahead	vehicle in traffic Collision with motor	No improper driving
11	2017-09-13	Wed 4:46 PM		2	2	1 Non-fatal injury	Rear-end	Dry	Daylight	Clear	Slowing or stopped in traffic Travelling straight ahead /	vehicle in traffic Collision with motor	Inattention / No improper driving
12	2017-09-28	Thu 5:37 PM		2	2	1 Non-fatal injury	Rear-end	Dry	Daylight	Clear	Slowing or stopped in traffic	vehicle in traffic	Glare / No improper driving
13	2017-12-10	Sun 10:28 AM		2		0 Not reported	Angle	Dry	Daylight	Clear	Not reported Changing lanes / Travelling	Not reported Collision with motor	Not reported Failure to keep in proper lane or
14	2018-01-06	Sat 4:00 PM		2		1 Non-fatal injury	Angle Sideswipe, same	Dry	Daylight	Clear	straight ahead	vehicle in traffic Collision with motor	running off road
15	2018-06-03	Sun 11:52 AM		2		0 Property damage only	direction	Dry	Daylight	Clear	Travelling straight ahead	vehicle in traffic	Unknown / Visibility obstructed
16	2018-08-01	Wed 4:52 PM		1		1 Non-fatal injury	Single vehicle crash	Dry	Daylight	Clear	Turning right Turning left / Travelling	Collision with motor	No improper driving / Unknown
17	2018-10-20	Sat 8:24 PM		2	<u>'</u>	2 Non-fatal injury	Angle	Dry	Dark - lighted roadway	Clear	straight ahead	vehicle in traffic Collision with light pole	Unknown
18	2019-01-14	Mon 7:49 AM		1		0 Property damage only	Single vehicle crash	Dry	Daylight	Cloudy	Travelling straight ahead Travelling straight ahead /	or other post/support Collision with motor	Distracted
19	2019-01-15	Tue 8:34 AM		2	<u> </u>	0 Not reported	Rear-end	Dry	Daylight	Clear / Cloudy	Slowing or stopped in traffic Travelling straight ahead /	vehicle in traffic Collision with motor	Followed too closely / Inattention
20	2019-05-06	Mon 3:30 PM		3	3	1 Non-fatal injury	Rear-end	Dry	Daylight	Clear	Slowing or stopped in traffic	vehicle in traffic Collision with motor	Illness / No improper driving
												vehicle in traffic /	
21	2019-06-13	Thu 5:48 PM		2	)	2 Non-fatal injury	Angle	Wet	Daylight	Rain	Turning left / Travelling straight ahead	Collision with other movable object	Driving too fast for conditions / No improper driving
21	2010-00-10	111d 0.401 W				2 Non-latal injury	Sideswipe, same				Travelling straight ahead /	Collision with motor	No improper driving / Inattention
22	2019-06-26	Wed 8:15 AM		3	3	0 Not reported	direction	Dry	Daylight	Cloudy	Changing lanes Turning left / Travelling	vehicle in traffic Collision with motor	/ Failed to yield right of way Made an improper turn / No
23	2019-08-06	Tue 5:31 PM		2	2	0 Property damage only	Angle	Dry	Daylight	Cloudy	straight ahead	vehicle in traffic	improper driving
24	2019-09-23	Mon 6:22 PM		2	2	1 Non-fatal injury	Rear-end	Dry	Dusk	Cloudy	Travelling straight ahead	Collision with motor vehicle in traffic	Followed too closely / No improper driving
25	2020-08-05	Wed 1:30 PM		2	2	1 Non-fatal injury	Angle	Dry	Daylight	Clear	Turning left / Travelling straight ahead	Collision with motor vehicle in traffic	Failed to yield right of way / No improper driving

#### Route 37 at Wood Rd./Rockdale St. Crash Data Lookup MassDOT Crash Data 2016-2020

26	2020-11-27	Fri 9:35 AM	1	0 Property damage only	Single vehicle crash	Dry	Daylight	Cloudy	Travelling straight ahead Making U-turn / Travelling	Collision with motor vehicle in traffic Collision with motor	Inattention / Distracted Made an improper turn /
27	2020-12-09	Wed 10:11 AM	2	1 Non-fatal injury	Rear-end	Dry	Daylight	Clear	straight ahead	vehicle in traffic	Unknown
28	2020-12-23	Wed 5:59 PM	2	4 Non-fatal injury	Sideswipe, opposite direction	Dry	Dark - lighted roadway	Clear	Turning left / Travelling straight ahead	Collision with motor vehicle in traffic	No improper driving / Inattention / Failed to yield right of way





Collision Diagram: RT 37/Granite St. at I-93 SB and North St.
Police Crash Reports 2016-20

# Route 37 at I-93 SB Ramps Crash Data Lookup MassDOT Crash Data 2016-2020 Road Surface Ambient Light Weather

						Road Surface	<b>Ambient Light</b>	Weather			
Index	Crash Date	Day Time	Peak Hour # Veh # Ir	njured Crash Severity	Manner of Collision	Conditions	Conditions	Conditions	Vehicle Actions Prior Crash Slowing or stopped in traffic /	Most Harmful Event Collision with motor	Driver Contributing Code
1	2016-01-04	Mon 2:26 PM	2	1 Non-fatal injury	Rear-end	Wet	Daylight	Cloudy / Snow	Travelling straight ahead Travelling straight ahead /	vehicle in traffic Collision with motor	No improper driving / Inattention Disregarded traffic signs, signals,
2	2016-01-06	Wed 12:49 PM	2	1 Non-fatal injury	Angle	Dry	Daylight	Clear	Turning left	vehicle in traffic Collision with motor	road markings / Unknown Disregarded traffic signs, signals,
3	2016-01-26	Tue 11:31 AM	2	0 Property damage only	Angle	Dry	Daylight	Clear	Travelling straight ahead Travelling straight ahead /	vehicle in traffic Collision with motor	road markings / No improper driving Disregarded traffic signs, signals,
4	2016-03-10	Thu 6:06 AM	2	2 Non-fatal injury	Angle	Dry	Daylight	Clear	Turning left	vehicle in traffic Collision with motor	road markings / No improper driving
5	2016-04-26	Tue 7:50 AM	2	0 Property damage only	Rear-end	Dry	Daylight	Cloudy	Travelling straight ahead	vehicle in traffic	No improper driving / Inattention
6	2016-05-17	Tue 3:07 PM	2	1 Non-fatal injury	Angle	Dry	Daylight	Cloudy	Turning right / Travelling straight ahead	Collision with motor vehicle in traffic	Made an improper turn / No improper driving
7	2016-11-06	Sun 1:37 PM	2	1 Non-fatal injury	Rear-end	Wet	Daylight	Cloudy	Slowing or stopped in traffic / Travelling straight ahead	Collision with motor vehicle in traffic	No improper driving / Followed too closely
									Slowing or stopped in traffic /	Collision with motor	Disregarded traffic signs, signals, road markings / No improper driving /
8	2017-04-06	Thu 12:34 PM	2	0 Property damage only	Rear-end	Wet	Daylight	Rain / Cloudy	Travelling straight ahead	vehicle in traffic Collision with light pole	Distracted
9	2017-06-26	Mon 3:19 PM	1	0 Property damage only	Single vehicle crash	Dry	Daylight	Clear	Travelling straight ahead	or other post/support Collision with motor	Physical impairment
10	2017-10-26	Thu 2:47 PM	2	1 Non-fatal injury	Rear-end	Wet	Daylight	Rain	Entering traffic lane	vehicle in traffic Collision with motor	No improper driving / Unknown Disregarded traffic signs, signals,
11	2018-03-08	Thu 4:16 PM	2	0 Property damage only	Angle	Wet	Daylight Dark - lighted	Cloudy	Travelling straight ahead Slowing or stopped in traffic /	vehicle in traffic Collision with motor	road markings / No improper driving Followed too closely / Inattention /
12	2018-04-06	Fri 9:35 PM	4	0 Property damage only	Rear-end	Dry	roadway	Clear	Travelling straight ahead	vehicle in traffic Collision with motor	No improper driving
13	2018-10-11	Thu 2:18 PM	1	0 Property damage only	Angle	Wet	Daylight Dark - lighted	Cloudy	Slowing or stopped in traffic Travelling straight ahead /	vehicle in traffic Collision with other	No improper driving
14	2018-10-27	Sat 8:07 PM	2	1 Non-fatal injury	Angle	Wet	roadway	Rain	Turning left	movable object Collision with motor	No improper driving / Inattention Disregarded traffic signs, signals,
15	2019-04-19	Fri 12:35 PM	2	0 Property damage only	Angle	Dry	Daylight	Clear	Travelling straight ahead	vehicle in traffic	road markings / No improper driving No improper driving / Inattention /
16	2019-06-14	Fri 1:45 PM	2	2 Non-fatal injury	Angle	Dry	Daylight	Clear	Travelling straight ahead / Turning left	Collision with motor vehicle in traffic	Disregarded traffic signs, signals, road markings
17	2019-08-02	Fri 11:29 AM	3	Property damage only	-	Dry	Daylight	Clear	Slowing or stopped in traffic / Travelling straight ahead	Collision with motor vehicle in traffic	No improper driving / Inattention / Distracted
18	2019-08-25	Sun 12:50 PM	2	Property damage only	Sideswipe, same direction	Dry	Daylight	Clear	Entering traffic lane / Travelling straight ahead	Collision with motor vehicle in traffic	No improper driving
		Tue 6:52 PM					Daylight Dark - lighted roadway	Cloudy / Rain	Slowing or stopped in traffic / Travelling straight ahead	Collision with motor vehicle in traffic	Followed too closely / Unknown / No improper driving
19	2019-10-29		3	Property damage only		Wet	•	•		Collision with motor vehicle in traffic	•
20	2019-10-30	Wed 1:49 PM	2	0 Property damage only	-	Dry	Daylight Dark - lighted	Cloudy	Travelling straight ahead Slowing or stopped in traffic /	Collision with motor	No improper driving / Inattention /
21	2020-01-18	Sat 5:33 PM	2	Property damage only		Wet	roadway	Snow	Travelling straight ahead	vehicle in traffic Collision with motor	Distracted
22	2020-06-22	Mon 2:04 PM	2	1 Non-fatal injury	Angle	Dry	Daylight	Clear	Travelling straight ahead	vehicle in traffic	No improper driving

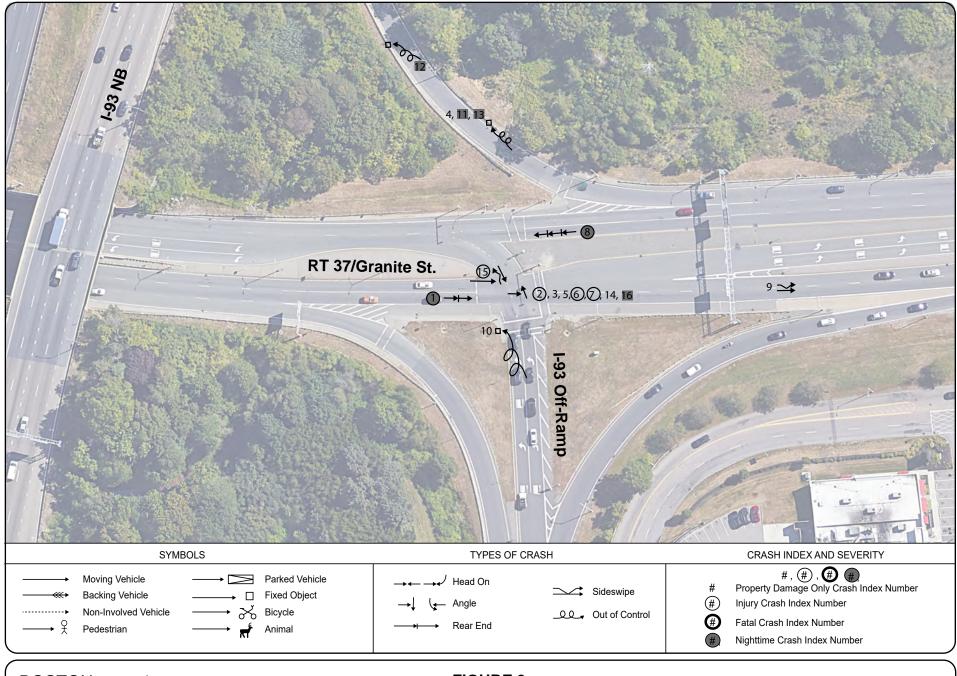




FIGURE 3 Collision Diagram: RT 37/Granite St. at I-93 NB Police Crash Reports 2016-20

#### Route 37 at I-93 NB Ramps Crash Data Lookup MassDOT Crash Data 2016-2020

Index	Crash Date	Day	Time	Peak Hour # Veh	# Injured	Crash Severity	Manner of Collision	Road Surface Conditions	Ambient Light Conditions Dark - lighted	Weather Conditions	Vehicle Actions Prior Crash Slowing or stopped in traffic /	Most Harmful Event Collision with motor	<b>Driver Contributing Code</b> No improper driving / Inattention /
1	2016-01-01	l F	Fri 2:01 AM		2	1 Non-fatal injury	Rear-end	Dry	roadway	Clear	Travelling straight ahead	vehicle in traffic	Distracted
2	2016-03-04	ļ F	Fri 8:19 AM		2	1 Non-fatal injury	Angle	Dry	Daylight	Clear	Travelling straight ahead	Collision with motor vehicle in traffic Collision with motor	No improper driving / Disregarded traffic signs, signals, road markings
3	2016-05-25	5 We	ed 6:51 AM		2	0 Property damage only	Angle	Dry	Daylight	Clear	Travelling straight ahead	vehicle in traffic	No improper driving / Unknown
4	2016-05-26	S Th	nu 5:20 PM		1	0 Property damage only	Single vehicle crash Sideswipe, opposite		Daylight	Clear	Travelling straight ahead	Collision with guardrail Collision with motor	Inattention
5	2016-06-09	) Th	nu 2:54 PM		2	0 Property damage only	direction	Dry	Daylight	Cloudy	Travelling straight ahead	vehicle in traffic	No improper driving
6	2016-06-24	l F	Fri 7:44 PM		2	3 Non-fatal injury	Angle	Dry	Daylight	Clear	Travelling straight ahead / Slowing or stopped in traffic Turning left / Travelling straight	Collision with motor vehicle in traffic Collision with motor	No improper driving / Disregarded traffic signs, signals, road markings
7	2016-08-19	) F	Fri 6:06 PM		2	4 Non-fatal injury	Angle	Dry	Daylight	Clear	ahead	vehicle in traffic	Unknown
8	2016-12-14	l W€	ed 10:09 PM		3	4 Non-fatal injury	Rear-end Sideswipe, same	Dry	Dark - lighted roadway	Clear	Travelling straight ahead / Slowing or stopped in traffic Changing lanes / Slowing or	Collision with motor vehicle in traffic Collision with motor	Inattention / No improper driving
9	2017-01-10	) Tu	ue 4:26 PM		2	0 Property damage only	direction	Dry	Daylight	Clear	stopped in traffic	vehicle in traffic Collision with light pole	Unknown / No improper driving
10	2018-01-30	) Tu	ue 9:02 AM		1	0 Property damage only	Single vehicle crash	Ice	Daylight Dark - roadway not	Snow	Slowing or stopped in traffic	or other post/support	No improper driving Failure to keep in proper lane or
11	2018-03-15	5 Th	nu 8:40 PM		1	0 Property damage only	Single vehicle crash	Snow	lighted Dark - lighted	Clear	Travelling straight ahead	Collision with guardrail	running off road
12	2018-04-13	3 F	Fri 3:59 AM			0 Property damage only	· ·	•	roadway Dark - lighted	Not reported	Turning right	Collision with guardrail	No improper driving
13	2018-06-04	l Mo	on 9:20 PM		1	0 Property damage only	Single vehicle crash	Wet	roadway	Rain	Travelling straight ahead	Collision with guardrail Collision with motor	Driving too fast for conditions
14	2018-06-09	) S	at 12:10 PM		2	0 Property damage only	Angle	Dry	Daylight	Clear	Travelling straight ahead	vehicle in traffic	No improper driving No improper driving / Disregarded
15	2020-07-11	ı s	at 10:51 AM		3	3 Non-fatal injury	Sideswipe, opposite direction	Dry	Daylight Dark - lighted	Clear	Travelling straight ahead Slowing or stopped in traffic /	Collision with motor vehicle in traffic Collision with motor	traffic signs, signals, road markings / Distracted Failed to yield right of way / No
16	2020-10-13	3 Tu	ue 6:34 PM		2	0 Property damage only	Angle	Wet	roadway	Rain	Turning left	vehicle in traffic	improper driving

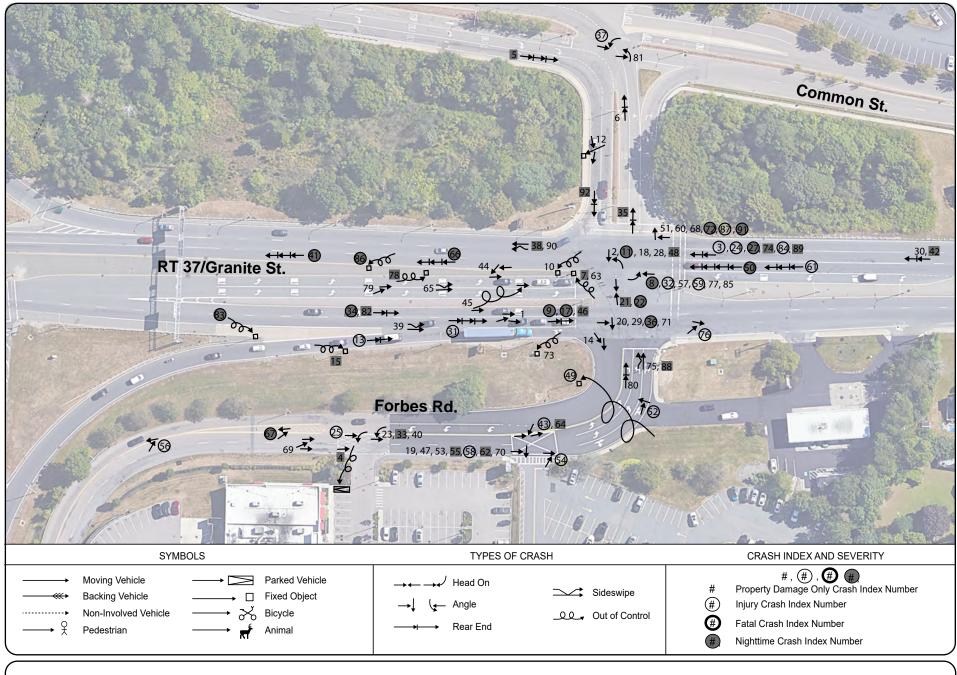




FIGURE 4
Collision Diagram: RT 37/Granite St. at Forbes St.
Police Crash Reports 2016-20

### Route 37 at Forbes Rd. Crash Data Lookup MassDOT Crash Data 2016-2020

	Mid55DOT Gra511 Data 2010-2020											
Index	Crash Date Day	y Time	Peak Hour # Veh	# Injured	Crash Severity	Manner of Collision		Ambient Light Conditions	Weather Conditions	Vehicle Actions Prior Crash		<b>Driver Contributing Code</b> Failure to keep in proper lane or running
										Changing lanes / Travelling		off road / No improper driving / No
1	01/01/2016	Fri 12:38 PM		3	0 Property damage only	Angle	Dry	Daylight	Cloudy	straight ahead		improper driving
•	01/01/2010	1 11 12.50 1 W		3	o i roperty damage only	Angic	ыу	Daylight	Cloudy	Travelling straight ahead /		No improper driving / Failed to yield right
2	01/05/2016	Tue 8:35 AM		2	0 Property damage only	Angle	Dry	Daylight	Clear	Turning left		of way / Made an improper turn
_	01/03/2010	Tuc 0.55 AW		_	o i roperty damage only	Angic	ыу	Daylight	Olcai			Inattention / Followed too closely / No
3	01/12/2016	Tue 8:34 AM		2	1 Non-fatal injury	Rear-end	Dry	Daylight	Clear	Travelling straight ahead		improper driving
J	01/12/2010	1 dC 0.0+7 lW		_	1 Non-latal Injury	rtoar-ond	Бту	Dark - lighted	Olcai	Turning left / Travelling straight		No improper driving / Failed to yield right
4	01/15/2016	Fri 8:07 PM		3	0 Property damage only	Angle	Dry	roadway	Clear	ahead / Parked		of way / Made an improper turn
•	0 1/ 10/2010	0.07		·	o r reporty damage omy	7 tinglio	2.,	,	Snow / Sleet, hail			, , ,
								Dark - lighted	(freezing rain or		Collision with motor	Driving too fast for conditions / Followed
5	03/04/2016	Fri 9:31 PM		3	0 Property damage only	Rear-end	Ice	roadway	drizzle)	Travelling straight ahead		too closely / No improper driving
					· · · · · · · · · · · · · · · · · · ·			•	•		Collision with motor	
6	05/27/2016	Fri 11:03 AM		2	0 Property damage only	Rear-end	Dry	Daylight	Clear	Turning left / Changing lanes	vehicle in traffic	No improper driving
					, , , ,		,	Dark - lighted		3 3	Collision with light pole or	
7	08/26/2016	Fri 1:55 AM		1	0 Property damage only	Single vehicle crash	Dry	roadway	Cloudy	Turning left		Inattention
							•	Dark - lighted	•	Travelling straight ahead /	Collision with motor	No improper driving / Disregarded traffic
8	10/09/2016	Sun 6:35 PM		2	3 Non-fatal injury	Angle	Wet	roadway	Rain	Turning left	vehicle in traffic	signs, signals, road markings
								Dark - lighted		Slowing or stopped in traffic /	Collision with motor	No improper driving / Followed too closely
9	10/09/2016	Sun 9:45 PM		2	1 Non-fatal injury	Rear-end	Wet	roadway	Rain	Travelling straight ahead	vehicle in traffic	/ Other improper action
											Ŭ.	Fatigued/asleep / Failure to keep in
10	10/17/2016	Mon 8:50 AM		1	0 Property damage only	Single vehicle crash	Dry	Daylight	Clear	Travelling straight ahead		proper lane or running off road
								Dark - lighted		Travelling straight ahead /	Collision with motor	
11	10/22/2016	Sat 7:20 PM		2	1 Non-fatal injury	Angle	Dry	roadway	Cloudy	Turning left	vehicle in traffic	Unknown
										Travelling straight ahead /	O 111 1 111 1	
				_						Turning right / Slowing or		No improper driving / Driving too fast for
12	10/28/2016	Fri 5:15 PM		3	0 Property damage only	Angle	Wet	Daylight	Rain	stopped in traffic		conditions / Over-correcting/over-steering
40	44/40/0040	\\\  4:00 D\\		0	4 Non-fatalinian	Danasa	D	D - di-da	Ol	Slowing or stopped in traffic / Travelling straight ahead	Collision with motor vehicle in traffic	No increase an ability of the attention
13	11/16/2016	Wed 4:03 PM		2	1 Non-fatal injury	Rear-end	Dry	Daylight	Cloudy	Travelling straight ahead /	Collision with motor	No improper driving / Inattention
14	12/20/2016	Tue 9:37 AM		2	Droporty damage only	Angle	Dry	Daylight	Clear	Turning right		No improper driving
14	12/20/2010	Tue 9.57 AIVI		2	Property damage only	Angle	ыу	Daylight Dark - lighted	Cleal	ranning right	vornoio iii ti dino	No improper driving
15	01/13/2017	Fri 6:07 AM		1	1 Non-fatal injury	Single vehicle crash	Wet	roadway	Clear	Travelling straight ahead	Collision with utility pole	Fatigued/asleep
.0	01/10/2017	111 0.07 7 111		•	1 Worr rater injury	chigie vernole erden	*****	Dark - lighted	Oloui	Travelling straight ahead	· , , ,	r dugdod/doloop
16	01/14/2017	Sat 10:06 PM		1	0 Not Reported	Single vehicle crash	Drv	roadway	Clear	Travelling straight ahead	Collision with utility pole	Not reported
					· · · · · · · · · · · · · · · · · · ·	<b>g</b>	,	•	Rain / Sleet, hail		• •	
									(freezing rain or		Collision with motor	Driving too fast for conditions / Followed
17	02/07/2017	Tue 4:09 PM		2	1 Non-fatal injury	Rear-end	Wet	Dawn	drizzle)	Slowing or stopped in traffic	vehicle in traffic	too closely / No improper driving
								Dark - lighted				Driving too fast for conditions / Followed
18	02/16/2017	Thu 10:10 PM		1	0 Property damage only	Head-on	Dry	roadway	Clear	Slowing or stopped in traffic		too closely / No improper driving
										Travelling straight ahead /		No improper driving / Failed to yield right
19	03/09/2017	Thu 1:11 PM		2	0 Property damage only	Angle	Dry	Daylight	Clear	Turning left		of way
											Collision with motor	
20	04/02/2017	Sun 3:50 PM		2	0 Property damage only	Angle	Dry	Daylight	Clear	Travelling straight ahead		No improper driving / Visibility obstructed
				_			_		•			No improper driving / Failed to yield right
21	04/19/2017	Wed 3:06 PM		2	0 Property damage only	Angle	Dry	Daylight	Clear	Travelling straight ahead		of way
00	04/00/0047	Th.: 0.40 DM		0	0 Duamantu d	Hand on	Dmi	Dark - lighted	Clavely	Tunicallina atmaiglet aleas d	Collision with motor vehicle in traffic	Na income a delivira
22	04/20/2017	Thu 8:10 PM		2	0 Property damage only	Head-on	Dry	roadway	Cloudy	Travelling straight ahead Travelling straight ahead /		No improper driving / Failed to yield right
23	05/23/2017	Tue 6:07 PM		2	1 Non-fatal injury	Head-on	Dny	Dawn	Cloudy	Turning left		of way
23	03/23/2017	146 0.07 FIVI		۷	i inon-ialai ilijury	i icau-on	Dry	Dawn	Cloudy	Travelling straight ahead /	Collision with motor	o,
24	06/07/2017	Wed 12:58 PM		2	0 Property damage only	Angle	Dry	Daylight	Clear	Turning left		No improper driving
4	00/01/2011	**CU 12.JU FIVI		_	o i roperty damage only	, angle	ا ر	Dayiigiit	Jicai			140 improper unvilly

#### Route 37 at Forbes Road Crash Data Lookup MassDOT Crash Data 2016-2020

25	07/24/2017	Mon 2:33 PM	2	1 Non-fatal injury	Rear-end	Wet	Daylight	Rain / Cloudy	Slowing or stopped in traffic / Travelling straight ahead	Collision with motor vehicle in traffic	No improper driving / Followed too closely / Operating defective equipment
	0172172011		_				,g		Travelling straight ahead /	Collision with motor	No improper driving / Failed to yield right
26	09/18/2017	Mon 4:45 PM	2	2 Non-fatal injury	Angle	Dry	Daylight	Cloudy	Turning left	vehicle in traffic	of way
07	00/20/2047	C-4 2.55 DM	4	O Not Donoutod	Cinale vahiale aveale	\\/a+	Davidiadat	Dain	Tuescallines etueiselet elece d	Collision with light pole or other post/support	
27	09/30/2017	Sat 3:55 PM	1	0 Not Reported	Single vehicle crash	Wet	Daylight Dark - lighted	Rain	Travelling straight ahead Slowing or stopped in traffic /	Collision with motor	Not reported No improper driving / Distracted /
28	10/12/2017	Thu 9:16 PM	2	1 Non-fatal injury	Rear-end	Dry	roadway	Clear	Travelling straight ahead	vehicle in traffic	Unknown
						•			Travelling straight ahead /	Collision with motor	No improper driving / Failed to yield right
29	10/18/2017	Wed 1:24 PM	2	0 Property damage only	Angle	Dry	Daylight	Clear	Turning left	vehicle in traffic	of way
30	10/27/2017	Fri 5:02 PM	2	0 Property damage only	Angle	Dry	Daylight	Clear	Travelling straight ahead	Collision with motor vehicle in traffic	Other improper action / Failed to yield right of way
30	10/21/2017	111 3.02 1 W	۷	o i roperty damage only	Angic	ыу	Daylight	Olcai	Slowing or stopped in traffic /	Collision with motor	Inattention / Followed too closely / No
31	11/12/2017	Sun 1:37 PM	2	0 Property damage only	Rear-end	Dry	Daylight	Clear	Travelling straight ahead	vehicle in traffic	improper driving
					_	_			Slowing or stopped in traffic /	Collision with motor	
32	11/17/2017	Fri 1:22 PM	3	1 Non-fatal injury	Rear-end	Dry	Daylight	Clear	Travelling straight ahead Travelling straight ahead /	vehicle in traffic Collision with motor	Not reported No improper driving / Inattention / Made
33	11/19/2017	Sun 12:33 PM	2	1 Non-fatal injury	Angle	Dry	Daylight	Clear	Turning left	vehicle in traffic	an improper turn
	,		_		,g.s	,	Dark - lighted	<b>3.54</b> .	Travelling straight ahead /		
34	11/25/2017	Sat 9:46 PM	2	0 Property damage only	Angle	Dry	roadway	Clear	Turning left	Not reported	Failed to yield right of way
0.5	40/40/0047	W 0:04 PM	0	4 Non-Establishum	Danasad	D	Dark - lighted	01	Slowing or stopped in traffic / Travelling straight ahead	Collision with motor vehicle in traffic	Followed too closely / No improper driving
35	12/13/2017	Wed 6:31 PM	2	1 Non-fatal injury	Rear-end	Dry	roadway Dark - lighted	Clear	Slowing or stopped in traffic /	Collision with motor	Pollowed too closely / No Improper driving
36	12/17/2017	Sun 8:07 PM	2	0 Property damage only	Rear-end	Dry	roadway	Clear	Travelling straight ahead	vehicle in traffic	Followed too closely / No improper driving
							Dark - lighted			Collision with motor	No improper driving / Other improper
37	12/20/2017	Wed 10:52 PM	2	4 Non-fatal injury	Angle	Dry	roadway	Clear	Travelling straight ahead	vehicle in traffic	action
								Sleet, hail (freezing rain or	Travelling straight ahead /	Collision with motor	
38	12/23/2017	Sat 2:25 PM	2	2 Non-fatal injury	Head-on	Wet	Daylight	drizzle)	Turning left	vehicle in traffic	No improper driving
					Sideswipe, same		Dark - lighted				
39	12/29/2017	Fri 7:09 PM	2	0 Property damage only	direction	Dry	roadway	Clear	Turning left / Turning right	Not reported	Unknown
40	01/09/2018	Tue 7:37 AM	2	0 Property damage only	Sideswipe, same direction	Dry	Daylight	Clear	Changing lanes / Travelling straight ahead	Collision with motor vehicle in traffic	No improper driving / Inattention
40	01/03/2010	1 de 7.07 / ((V)	_	o i roperty damage omy		Diy	Daylight	Olcai	Travelling straight ahead /	Collision with motor	The improper driving / matternion
41	02/03/2018	Sat 3:40 PM	2	0 Property damage only	Angle	Dry	Daylight	Clear	Turning left	vehicle in traffic	Not reported
40	00/04/0040	0.4504504	4	4.81 - 6.4.111	Б	5	Б		<del>-</del> " ' ' ' ' ' ' ' ' ' ' ' ' ' ' ' ' ' '	Collision with motor	N
42	02/24/2018	Sat 5:21 PM	4	1 Non-fatal injury	Rear-end	Dry	Dusk	Clear	Travelling straight ahead	vehicle in traffic	No improper driving Operating vehicle in erratic, reckless,
							Dark - lighted			Collision with motor	careless, negligent or aggressive manner
43	03/01/2018	Thu 5:42 AM	2	0 Property damage only	Rear-end	Dry	roadway	Clear	Travelling straight ahead	vehicle in traffic	/ No improper driving
									Turning left / Travelling straight		Failed to yield right of year / Linkneys /
44	03/10/2018	Sat 3:21 PM	3	2 Non-fatal injury	Angle	Dry	Daylight	Clear	ahead / Slowing or stopped in traffic	Collision with motor vehicle in traffic	Failed to yield right of way / Unknown / No improper driving
77	00/10/2010	Cat 0.211 W	O	2 Non-latal Injury	Aligic	Diy	Daylight	Olcai	Turning right / Turning left /	Collision with motor	No improper driving / Failed to yield right
45	03/15/2018	Thu 2:39 PM	3	0 Property damage only	Angle	Dry	Daylight	Clear	Travelling straight ahead	vehicle in traffic	of way / Made an improper turn
											Swerving or avoiding due to wind,
									Slowing or stopped in traffic /	Collision with motor	slippery surface, vehicle, object, non- motorist in roadway, etc. / No improper
46	04/14/2018	Sat 2:41 PM	3	0 Property damage only	Angle	Dry	Daylight	Cloudy	Travelling straight ahead	vehicle in traffic	driving
							Dark - lighted		Slowing or stopped in traffic /	Collision with motor	
47	04/21/2018	Sat 11:35 PM	2	0 Property damage only	Rear-end	Dry	roadway	Clear	Travelling straight ahead	vehicle in traffic Collision with other	Followed too closely / No improper driving
48	05/05/2018	Sat 3:55 PM	2	0 Property damage only	Angle	Dry	Daylight	Clear	Travelling straight ahead / Turning left	movable object	No improper driving
70	30/00/2010	Sat 0.00 i ivi	_	o i roporty damage only	, aigio	Di y	Dark - lighted	Jioui	Travelling straight ahead /	Collision with motor	No improper driving / Failed to yield right
49	05/19/2018	Sat 8:48 PM	2	0 Property damage only	Angle	Wet	roadway	Rain / Cloudy	Turning left	vehicle in traffic	of way

### Table X Crash Data Lookup MassDOT Crash Data 2016-2020

										0 111 1 111 1	
50	05/29/2018	Tue 10:20 AM	1	1 Non-fatal injury	Single vehicle crash	Dry	Daylight	Clear / Cloudy	Travelling straight ahead	Collision with motor vehicle in traffic	Operating defective equipment / Unknown
30	03/29/2016	Tue 10.20 AIVI	ı	i Non-iatai injury	Single verilcle crash	ыу	Daylight Dark - lighted	Clear / Cloudy	Slowing or stopped in traffic /	Collision with motor	No improper driving / Other improper
51	05/29/2018	Tue 9:14 PM	4	2 Non-fatal injury	Rear-end	Dry	roadway	Clear	Travelling straight ahead	vehicle in traffic	action
				, ,		•				Collision with motor	
52	06/05/2018	Tue 4:21 PM	2	0 Property damage only	Angle	Dry	Daylight	Clear	Travelling straight ahead	vehicle in traffic	Unknown
									Slowing or stopped in traffic /	Collision with motor	
53	06/13/2018	Wed 6:09 PM	2	1 Non-fatal injury	Angle	Dry	Daylight	Cloudy	Travelling straight ahead	vehicle in traffic	No improper driving / Distracted
E 4	06/13/3019	Mod 6:02 DM	2	O Dranarty damaga anly	Analo	Dmi	Doulight	Clear	Travelling straight ahead / Turning left	Collision with motor vehicle in traffic	Not reported
54	06/13/2018	Wed 6:02 PM	2	0 Property damage only	Angle	Dry	Daylight	Clear	Travelling straight ahead /	Collision with motor	Not reported  No improper driving / Failed to yield right
55	08/01/2018	Wed 6:59 PM	2	1 Non-fatal injury	Angle	Dry	Daylight	Clear	Turning right	vehicle in traffic	of way
	00/01/2010		_		Sideswipe, same	,	2 s.yg	0.54.	Travelling straight ahead /	Collision with motor	•
56	08/03/2018	Fri 7:15 PM	2	0 Property damage only	direction	Dry	Dawn	Clear	Turning left	vehicle in traffic	No improper driving / Unknown
										Collision with motor	
57	09/11/2018	Tue 9:17 AM	2	1 Non-fatal injury	Angle	Wet	Daylight	Rain	Travelling straight ahead	vehicle in traffic	No improper driving / Fatigued/asleep
									T	0-11:-:	Disregarded traffic signs, signals, road
EO	00/26/2019	Mod 11:10 AM	2	O Dranarty damaga anly	Analo	Dmi	Douliaht	Clear	Travelling straight ahead / Turning left	Collision with motor vehicle in traffic	markings / Failed to yield right of way / No improper driving
58	09/26/2018	Wed 11:49 AM	2	0 Property damage only	Angle	Dry	Daylight	Clear	running len	veriloie iii trailie	Failure to keep in proper lane or running
									Travelling straight ahead /	Collision with motor	off road / Failed to yield right of way / No
59	10/07/2018	Sun 4:04 PM	2	1 Non-fatal injury	Angle	Dry	Daylight	Cloudy	Turning right	vehicle in traffic	improper driving
										Collision with motor	Disregarded traffic signs, signals, road
60	10/17/2018	Wed 2:35 PM	1	1 Non-fatal injury	Angle	Dry	Daylight	Clear	Turning left	vehicle in traffic	markings
						_				Collision with motor	No improper driving / Disregarded traffic
61	11/01/2018	Thu 11:21 AM	2	0 Property damage only	Angle	Dry	Daylight	Clear	Travelling straight ahead	vehicle in traffic Collision with motor	signs, signals, road markings
62	12/11/2018	Tue 11:18 AM	3	1 Non-fatal injury	Rear-end	Dry	Daylight	Clear	Slowing or stopped in traffic / Travelling straight ahead	vehicle in traffic	No improper driving / Inattention / Distracted
02	12/11/2010	Tue TT. TO AIVI	3	i Non-iatai injury	Near-end	ыу	Daylight Dark - lighted	Cleal	Travelling straight ahead /	Collision with motor	No improper driving / Failed to yield right
63	12/30/2018	Sun 5:21 PM	2	0 Property damage only	Angle	Dry	roadway	Clear	Turning left	vehicle in traffic	of way
				. 1 , 3 ,	3	,				Collision with light pole or	r
64	01/08/2019	Tue 8:57 AM	1	0 Property damage only	Single vehicle crash	Wet	Daylight	Cloudy	Turning left	other post/support	Inattention
									Turning left / Travelling straight		
0.5	0.4/4.5/0.040	M 7.00 DM	•	0.0	A 1	5	Dark - lighted	01 1	ahead / Slowing or stopped in traffic	Collision with motor vehicle in traffic	No improper driving / Failed to yield right
65	04/15/2019	Mon 7:30 PM	3	0 Property damage only	Angle Sideswipe, same	Dry	roadway	Cloudy	Changing lanes / Travelling	Collision with motor	of way
66	04/16/2019	Tue 7:20 PM	2	0 Property damage only	direction	Dry	Daylight	Clear	straight ahead	vehicle in traffic	Not reported
00	04/10/2013	1 de 7.201 W	_	o i roporty damage omy		Diy	Dark - lighted	Olcai	Turning left / Slowing or	Collision with motor	No improper driving / Inattention /
67	04/20/2019	Sat 9:19 PM	3	1 Non-fatal injury	Rear-end	Wet	roadway	Rain	stopped in traffic	vehicle in traffic	Distracted
							Dark - lighted		Travelling straight ahead / Not	Collision with other	
68	06/07/2019	Fri 9:46 PM	2	1 Non-fatal injury	Angle	Dry	roadway	Clear	reported	movable object	Unknown
	00/05/55:-	TI 0.07 F::				-	<b>5</b>	<b>.</b>	<del>-</del>	Collision with motor	No improper driving / Other improper
69	06/20/2019	Thu 6:07 PM	2	0 Property damage only	Angle	Dry	Daylight	Cloudy	Travelling straight ahead Changing lanes / Travelling	vehicle in traffic Collision with motor	action  No improper driving / Failed to yield right
70	07/27/2019	Sat 6:34 PM	3	0 Property damage only	Angle	Dry	Daylight	Clear	straight ahead	vehicle in traffic	of way
70	01/21/2015	Gat 0.541 W	3	o i roperty damage omy	Aligic	ыу	Daylight	Olcai	Travelling straight ahead /	Collision with motor	J,
71	07/30/2019	Tue 4:46 PM	2	0 Property damage only	Angle	Dry	Daylight	Clear	Turning left	vehicle in traffic	No improper driving
				1 , 0 ,	0	,	, 0			Collision with motor	No improper driving / Failed to yield right
72	08/12/2019	Mon 11:20 AM	2	0 Property damage only	Angle	Dry	Daylight	Clear	Travelling straight ahead	vehicle in traffic	of way
											Disregarded traffic signs, signals, road
							Dorle Bakter			Collinian with more to	markings / Operating vehicle in erratic,
73	08/12/2019	Mon 10:12 PM	2	1 Non-fatal injury	Angle	Dry	Dark - lighted roadway	Clear	Travelling straight ahead	Collision with motor vehicle in traffic	reckless, careless, negligent or aggressive manner / No improper driving
13	00/12/2019	191011 10.12 1 191	۷	i Non-ialai Injury	Aligie	ыу	· Jaamay	Oleai	Travelling Straight aneau	Collision with motor	agg. 236.00 mammer, 700 mproper anving
74	08/17/2019	Sat 2:42 PM	1	0 Property damage only	Single vehicle crash	Dry	Daylight	Clear	Turning left	vehicle in traffic	Unknown
				. , 5,	<u> </u>	•	, 0		<u> </u>		

#### Route 37 at Forbes Rd. Crash Data Lookup MassDOT Crash Data 2016-2020

Collision with other

										movable object / Collision	
							Dark - lighted		Slowing or stopped in traffic /	with motor vehicle in	
75	00/00/0040	Mars 0:00 DM	0	O Duananti damana anki	Deen and	D.m. /	roadway	Ola am	Travelling straight ahead	traffic	No improve an abilities of the attacktions
75	09/23/2019	Mon 8:06 PM	2	0 Property damage only	Rear-end Sideswipe. same	Dry	Toauway	Clear	Travelling straight aneau	Collision with motor	No improper driving / Diagogarded traffic
	40/07/0040		•	0.5	direction	<b>5</b>	D 11 1 1	01	T : 1.6	vehicle in traffic	No improper driving / Disregarded traffic signs, signals, road markings
76	10/07/2019	Mon 10:42 AM	2	0 Property damage only	direction	Dry	Daylight	Clear	Turning left	verilcle in traffic	
									Clausing or atomned in traffic /	Collision with motor	No improper driving / Inattention /
	40/04/0040	M 4 04 BM	•	4.81	Α	<b>5</b>	D " 1 (	01	Slowing or stopped in traffic / Turning right	vehicle in traffic	Disregarded traffic signs, signals, road markings
77	10/21/2019	Mon 1:21 PM	2	1 Non-fatal injury	Angle	Dry	Daylight	Clear	5 5		3
	40/04/0040	TI 40 40 DM	•	0.5	Α	5	D 11.1.1	01	Travelling straight ahead / Turning left	Collision with motor vehicle in traffic	No improper driving / Disregarded traffic signs, signals, road markings
78	10/24/2019	Thu 12:46 PM	2	0 Property damage only	Angle	Dry	Daylight	Clear	ruming left		signs, signals, road markings
	4.4/0.0/0.04.0	W 1545 BM	4	0.5	0: 1 1:1	5	Dark - lighted	N (D ( )	<del>-</del> "	Collision with motor vehicle in traffic	N
79	11/06/2019	Wed 5:15 PM	1	Property damage only	Single vehicle crash	Dry	roadway	Not Reported	Travelling straight ahead		No improper driving
	40/00/0040	F: 44.00 AM	•			_	D 11.1.	<b>0</b> 1 1		Collision with motor vehicle in traffic	
80	12/06/2019	Fri 11:08 AM	2	0 Property damage only	Angle	Dry	Daylight	Cloudy	Changing lanes		Unknown
						_			Slowing or stopped in traffic /	Collision with motor vehicle in traffic	
81	12/06/2019	Fri 1:47 PM	2	0 Property damage only	Rear-end	Dry	Daylight	Cloudy	Travelling straight ahead		No improper driving / Distracted
					Sideswipe, opposite				Travelling straight ahead /	Collision with motor	
82	12/09/2019	Mon 9:42 AM	2	0 Property damage only	direction	Wet	Daylight	Rain / Cloudy	Turning left	vehicle in traffic	No improper driving / Inattention
							Dark - lighted	•		Collision with motor	Inattention / Followed too closely / No
83	01/11/2020	Sat 7:03 PM	2	0 Property damage only	Rear-end	Wet	roadway	Cloudy	Travelling straight ahead	vehicle in traffic	improper driving
						_	Dark - lighted			0-11:-:	Failure to keep in proper lane or running
84	02/24/2020	Mon 10:19 PM	1	1 Non-fatal injury	Single vehicle crash	Dry	roadway	Clear	Leaving travel lane	Collision with utility pole	off road / Distracted
			_		_	_			Slowing or stopped in traffic /	Collision with motor	No improper driving / Inattention /
85	03/09/2020	Mon 3:03 PM	2	1 Non-fatal injury	Rear-end	Dry	Daylight	Clear	Travelling straight ahead	vehicle in traffic	Unknown
									<del>-</del> " ' ' ' ' ' ' ' ' ' ' ' ' ' ' ' ' ' '	0 11: : : : : :	No improper driving / Disregarded traffic
						_		•	Travelling straight ahead /	Collision with motor	signs, signals, road markings / Made an
86	05/22/2020	Fri 2:05 PM	2	0 Property damage only	Angle	Dry	Daylight	Clear	Turning left	vehicle in traffic	improper turn
						_	Dark - lighted	•			Over competing/ever etecning / In ettention
87	06/21/2020	Sun 1:12 AM	1	1 Non-fatal injury	Single vehicle crash	Dry	roadway	Clear	Travelling straight ahead	Collision with guardrail	Over-correcting/over-steering / Inattention
					0.1					0 11: : :::	No improper driving / Distracted /
	07/44/0000	T 754 DM	•		Sideswipe, opposite	_	D 11.1.	01		Collision with motor vehicle in traffic	Disregarded traffic signs, signals, road
88	07/14/2020	Tue 7:54 PM	2	2 Non-fatal injury	direction	Dry	Daylight	Clear	Travelling straight ahead		markings
	00/40/0000	TI 40 47 D14	•		Sideswipe, same	147.7	Dark - lighted	D : / O	Travelling straight ahead /	Collision with motor vehicle in traffic	No improper driving / Inattention /
89	09/10/2020	Thu 10:47 PM	2	0 Property damage only	direction	Wet	roadway	Rain / Cloudy	Turning left		Unknown
						_	Dark - lighted	•	Slowing or stopped in traffic /	Collision with motor	
90	09/16/2020	Wed 10:41 PM	2	0 Property damage only	Rear-end	Dry	roadway	Clear	Travelling straight ahead	vehicle in traffic	No improper driving / Unknown
			_		Sideswipe, same	_			Changing lanes / Travelling	Collision with motor	Other improper action / Unknown / No
91	09/25/2020	Fri 1:38 PM	2	0 Property damage only	direction	Dry	Daylight	Clear	straight ahead	vehicle in traffic	improper driving
			_			_	Dark - lighted		Travelling straight ahead /	Collision with motor	
92	12/18/2020	Fri 10:44 PM	2	2 Non-fatal injury	Angle	Ice	roadway	Clear	Turning left	vehicle in traffic	No improper driving
			_		_		Dark - lighted			Collision with motor	No improper driving / Followed too closely
93	12/21/2020	Mon 5:49 PM	2	0 Property damage only	Rear-end	Wet	roadway	Clear	Slowing or stopped in traffic	vehicle in traffic	/ Other improper action

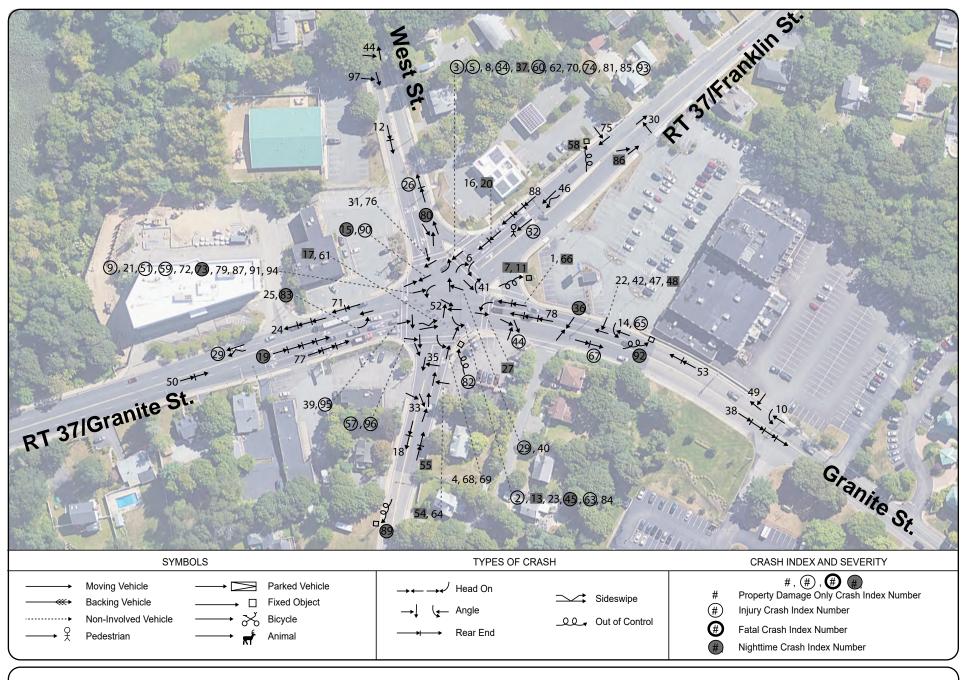




FIGURE 7
Collision Diagram: RT 37/Granite St. at West St. and Franklin St.
Police Crash Reports 2016-20

						J C . C. W					
Index	Crash Date Day	Time Pe	eak Hour # Veh # Inju	ured Crash Severity	Manner of Collision	Road Surface Conditions	Ambient Light Conditions	Weather Conditions	Vehicle Actions Prior Crash Slowing or stopped in traffic /	Most Harmful Event Collision with motor	Driver Contributing Code
1	2016-02-05 Fri	12:11 PM	2	0 Property damage only	Rear-end	Snow	Daylight	Snow	Changing lanes Travelling straight ahead /	vehicle in traffic Collision with other	No improper driving
2	2016-03-01 Tue	3:33 PM	2	1 Non-fatal injury	Angle	Dry	Daylight	Clear	Turning left Travelling straight ahead /	movable object Collision with motor	Unknown Failed to yield right of way / No improper
3	2016-04-02 Sat	9:31 AM	2	1 Non-fatal injury	Angle	Wet	Daylight	Rain	Turning left Travelling straight ahead /	vehicle in traffic Collision with motor	driving  No improper driving / Other improper
4	2016-04-20 Wed	7:25 AM	2	0 Property damage only	Angle	Dry	Daylight	Clear	Turning left	vehicle in traffic	action
5	2016-05-13 Fri	7:28 PM	2	1 Non-fatal injury	Angle	Wet	Daylight	Cloudy / Rain	Travelling straight ahead / Turning left	Collision with motor vehicle in traffic Collision with motor	Failed to yield right of way / No improper driving
6	2016-05-29 Sun	4:24 PM	2	0 Property damage only	Angle	Dry	Daylight Dark - lighted	Clear	Turning left / Turning right	vehicle in traffic Collision with motor	No improper driving
7	2016-06-09 Thu	3:58 AM	1	0 Property damage only	Single vehicle crash	Dry	roadway	Clear	Travelling straight ahead Travelling straight ahead /	vehicle in traffic Collision with motor	Fatigued/asleep Failed to yield right of way / No improper
8	2016-06-10 Fri	2:54 PM	2	0 Property damage only	Angle	Dry	Daylight	Clear	Turning left	vehicle in traffic	driving  No improper driving / Disregarded traffic
									Travelling straight ahead /	Collision with motor	signs, signals, road markings / Failed to
9	2016-06-30 Thu	3:59 PM	2	1 Non-fatal injury	Single vehicle crash	Dry	Daylight	Clear	Turning left	vehicle in traffic	yield right of way
10	2016-07-05 Tue	5:37 PM	2	Property damage only	Angle	Dry	Daylight	Clear	Travelling straight ahead / Turning left	Collision with motor vehicle in traffic	No improper driving
			2		· ·		Dark - lighted		-		Failure to keep in proper lane or running
11	2016-08-20 Sat	4:41 AM	1	Property damage only	Single vehicle crash	Dry	roadway	Clear	Travelling straight ahead Slowing or stopped in traffic /	Collision with curb Collision with motor	off road  No improper driving / Inattention /
12	2016-08-23 Tue	2:28 PM	2	0 Property damage only	Rear-end	Dry	Daylight	Clear	Travelling straight ahead	vehicle in traffic	Distracted
13	2016-08-29 Mon	9:52 PM	2	Property damage only	Angle	Dry	Dark - lighted roadway	Clear	Travelling straight ahead / Turning left	Collision with motor vehicle in traffic	Failed to yield right of way / No improper driving
14	2016-09-06 Tue	6:41 PM	2	Property damage only	Angle	Wet	Daylight	Cloudy / Rain	Travelling straight ahead / Turning left	Collision with motor vehicle in traffic	Failed to yield right of way / No improper driving
	2010 00 00 140	0.111 W	2	o i roporty damago omy	, anglo	Wot	Dark - lighted	Cloudy / Italii	Travelling straight ahead /	Collision with motor	Failed to yield right of way / No improper
15	2016-09-17 Sat	9:46 PM	2	2 Non-fatal injury	Head-on	Dry	roadway	Clear	Turning left Slowing or stopped in traffic /	vehicle in traffic Collision with motor	driving
16	2016-09-30 Fri	12:34 PM	2	0 Property damage only	Rear-end	Dry	Daylight	Clear / Cloudy	Travelling straight ahead	vehicle in traffic	No improper driving / Distracted Physical impairment / Failure to keep in
17	2016-10-10 Mon	9:44 PM	2	Property damage only	Sideswipe, same direction	Dry	Dark - lighted roadway	Clear	Changing lanes / Travelling straight ahead	Collision with motor vehicle in traffic	proper lane or running off road / No improper driving
				. ,		-	•		-	Collision with motor	
18	2016-11-01 Tue	7:48 AM	2	0 Property damage only	Rear-end	Dry	Daylight Dark - lighted	Clear	Travelling straight ahead Slowing or stopped in traffic /	vehicle in traffic Collision with other	No improper driving / Inattention
19	2016-11-30 Wed	4:36 PM	4	1 Non-fatal injury	Rear-end	Wet	roadway	Cloudy / Rain	Travelling straight ahead	movable object	Unknown / No improper driving
20	2016-12-21 Wed	6:20 PM	2	0 Property damage only	Rear-end	Dry	Dark - lighted roadway	Clear	Slowing or stopped in traffic / Travelling straight ahead	Collision with motor vehicle in traffic	No improper driving / Distracted
0	2010 12 21 7704	0.201 111	_	o i roporty damage omy	rtodi ond	2.,	•	Ciodi	Travelling straight ahead /	Collision with motor	No improper driving / Failed to yield
21	2017-02-14 Tue	10:01 AM	2	0 Property damage only	Angle	Dry	Daylight	Clear	Turning left Travelling straight ahead /	vehicle in traffic Collision with motor	right of way / Made an improper turn
22	2017-02-28 Tue	9:05 AM	2	0 Property damage only	Angle	Dry	Daylight	Clear	Turning left	vehicle in traffic	No improper driving
23	2017-03-22 Wed	8:18 AM	2	0 Property damage only	Angle	Dry	Daylight	Clear	Travelling straight ahead / Turning left	Collision with motor vehicle in traffic	No improper driving
24	2017-04-10 Mon	9:55 AM	3	0 Property damage only	Rear-end	Dry	Daylight	Clear	Slowing or stopped in traffic / Travelling straight ahead	Collision with motor vehicle in traffic	Unknown / No improper driving
25	2017-04-11 Tue	12:17 PM	2	0 Property damage only	Angle	Dry	Daylight	Clear / Cloudy	Travelling straight ahead / Turning left	Collision with motor vehicle in traffic	No improper driving

### Table X Crash Data Lookup MassDOT Crash Data 2016-2020

26	2017-05-04 Thu	2:44 PM	2	1 Non-fatal injury	Rear-end	Dry	Daylight	Clear	Slowing or stopped in traffic / Travelling straight ahead	Collision with motor vehicle in traffic	No improper driving / Inattention
27	2017-05-25 Thu	12:44 AM	2	Property damage only	Angle	Dry	Dark - lighted roadway	Clear	Travelling straight ahead / Turning left	Collision with other movable object	Inattention / Disregarded traffic signs, signals, road markings / No improper driving
28	2017-05-25 Thu	11:14 AM	2	1 Non-fatal injury	Angle	Wet	Daylight	Cloudy / Rain	Travelling straight ahead	Collision with motor vehicle in traffic	Inattention / Disregarded traffic signs, signals, road markings / No improper driving
					Sideswipe, same					Collision with motor	No improper driving / Inattention / Failure to keep in proper lane or running
29	2017-06-15 Thu	7:55 AM	3	1 Non-fatal injury	direction	Dry	Daylight	Clear	Travelling straight ahead Travelling straight ahead /	vehicle in traffic Collision with motor	off road
30	2017-06-16 Fri	5:19 PM	2	0 Property damage only	Angle	Wet	Daylight	Cloudy / Rain	Entering traffic lane Slowing or stopped in traffic /	vehicle in traffic Collision with motor	No improper driving
31	2017-07-01 Sat	5:04 PM	3	0 Property damage only	Angle	Dry	Daylight	Clear / Cloudy	Travelling straight ahead	vehicle in traffic Collision with	Unknown / No improper driving
32	2017-07-25 Tue	7:25 AM	1	1 Non-fatal injury	Single vehicle crash	Wet	Daylight	Cloudy / Rain	Travelling straight ahead	pedestrian	No improper driving
33	2017-09-26 Tue	11:29 AM	4	Property damage only	Angle	Dry	Daylight	Clear	Travelling straight ahead / Turning left / Slowing or stopped in traffic	Collision with motor vehicle in traffic	Disregarded traffic signs, signals, road markings / No improper driving
34	2017-11-18 Sat	3:41 PM	2	1 Non-fatal injury	Angle	Dry	Daylight	Clear	Travelling straight ahead / Turning left	Collision with motor vehicle in traffic	Not Reported
35	2017-12-01 Fri	2:28 PM	2	Property damage only	Angle	Dry	Daylight	Clear	Travelling straight ahead / Turning left	Collision with motor vehicle in traffic	No improper driving
					•		Dark - lighted roadway		•	Collision with motor vehicle in traffic	No improper driving / Inattention
36	2018-01-22 Mon	11:32 PM	2	1 Non-fatal injury	Head-on	Wet	Toauway	Cloudy	Travelling straight ahead	venicle in trainc	No improper driving / Operating vehicle
							Dark - lighted		Travelling straight ahead /	Collision with motor	in erratic, reckless, careless, negligent or aggressive manner / Failed to yield
37	2018-02-20 Tue	1:01 AM	2	Property damage only	Angle	Wet	roadway	Cloudy	Turning left	vehicle in traffic Collision with motor	right of way
38	2018-03-20 Tue	7:30 AM	4	0 Property damage only	Rear-end	Dry	Daylight	Clear	Slowing or stopped in traffic Travelling straight ahead /	vehicle in traffic Collision with motor	No improper driving Failed to yield right of way / No improper
39	2018-06-12 Tue	2:21 PM	2	0 Property damage only	Angle	Dry	Daylight	Clear	Turning left Travelling straight ahead /	vehicle in traffic Collision with motor	driving
40	2018-07-02 Mon	8:23 AM	2	0 Property damage only	Head-on	Dry	Daylight	Clear / Cloudy	Turning left	vehicle in traffic	Unknown / No improper driving No improper driving / Failed to yield
41	2018-07-11 Wed	5:49 AM	2	0 Property damage only	Angle	Wet	Daylight	Clear	Turning left / Turning right	vehicle in traffic	right of way / Made an improper turn
										Collision with other movable object /	
42	2018-07-24 Tue	7:17 PM	2	0 Property damage only	Angle	Dry	Daylight	Clear	Travelling straight ahead / Turning left	Collision with motor vehicle in traffic	No improper driving
43	2018-07-26 Thu	5:13 PM	2	0 Property damage only	Angle	Wet	Daylight	Rain	Travelling straight ahead / Entering traffic lane	Collision with motor vehicle in traffic	No improper driving / Inattention
									Entering traffic lane / Slowing or stopped in traffic / Travelling	Collision with motor vehicle in traffic /	
44	2018-08-11 Sat	3:54 PM	3	1 Non-fatal injury	Angle	Wet	Daylight Dark - lighted	Rain	straight ahead	Other Collision with motor	Unknown / No improper driving Failed to yield right of way / No improper
45	2018-09-16 Sun	8:20 PM	2	2 Non-fatal injury	Angle	Dry	roadway	Clear	Turning left / Turning right	vehicle in traffic	driving
					Cidoquina acres				Changing lange / Travellier	Collinion with most	Swerving or avoiding due to wind, slippery surface, vehicle, object, non-
46	2018-09-28 Fri	5:33 PM	2	0 Property damage only	Sideswipe, same direction	Dry	Daylight	Cloudy	Changing lanes / Travelling straight ahead	Collision with motor vehicle in traffic	motorist in roadway / No improper driving

									Travelling straight ahead /	Collision with motor	Failed to yield right of way / No improper
47	2018-10-02 Tue	7:54 AM	2	0 Property damage only	Angle	Wet	Daylight	Cloudy / Rain	Turning left	vehicle in traffic	driving
48	2018-10-02 Tue	7:16 PM	2	Property damage only	Sideswipe, opposite direction	Wet	Dark - roadway not lighted	Rain	Slowing or stopped in traffic / Travelling straight ahead	Collision with motor vehicle in traffic	Unknown / No improper driving
				o r reporty damage emy			_		Travelling straight ahead /	Collision with motor	Failed to yield right of way / No improper
49	2018-11-10 Sat	12:26 PM	2	0 Property damage only	Angle	Dry	Daylight	Clear	Turning left Slowing or stopped in traffic /	vehicle in traffic Collision with motor	driving
50	2018-11-12 Mon	10:17 AM	2	0 Property damage only	Rear-end	Dry	Daylight	Clear	Travelling straight ahead	vehicle in traffic	Inattention / Glare / No improper driving
51	2018-11-21 Wed	8:35 AM	2	2 Non-fatal injury	Angle	Dry	Daylight	Clear / Cloudy	Travelling straight ahead / Turning left	Collision with motor vehicle in traffic	Disregarded traffic signs, signals, road markings / No improper driving
<b>0</b> 1	2010-11-21 WCG	0.00 / tivi	2	2 Non-ratal injury	Angle	Diy	Daylight	Olcai / Oloudy	Travelling straight ahead /		
52	2018-12-07 Fri	9:26 AM	3	Property damage only	Angle	Dry	Daylight	Clear	Turning left / Slowing or stopped in traffic	Collision with motor vehicle in traffic	Failed to yield right of way / Unknown / No improper driving
02	2010 12 07 111			o r reporty damage emy	, ungre	•	Dayiigiit			Collision with motor	No improper driving / Other improper
53	2018-12-10 Mon	7:04 AM	2	Property damage only	Rear-end	Dry	Daylight	Clear	Slowing or stopped in traffic Turning right / Slowing or	vehicle in traffic Collision with motor	action
54	2018-12-18 Tue	6:53 AM	2	0 Property damage only	Angle	Ice	Dawn	Clear	stopped in traffic	vehicle in traffic	No improper driving
<i>EE</i>	2019 12 19 Tue	6.22 AM	2	O Proporty domago only	Door and	loo	Dawn	Clear	Slowing or stopped in traffic	Collision with motor vehicle in traffic	No improper driving
55	2018-12-18 Tue	6:23 AM	2	Property damage only	Rear-end	Ice	Dawn Dark - lighted	Clear Rain / Fog,	Travelling straight ahead /	Collision with motor	No improper driving
56	2019-01-08 Tue	7:00 PM	2	0 Not Reported	Angle	Wet	roadway	smog, smoke	Turning left	vehicle in traffic	Not Reported
57	2019-01-30 Wed	8:28 AM	3	1 Non-fatal injury	Angle	Dry	Daylight	Not Reported	Slowing or stopped in traffic / Travelling straight ahead	Collision with motor vehicle in traffic	Disregarded traffic signs, signals, road markings / No improper driving
31	2019-01-30 Wed	0.20 AIVI	3	i Non-iatai injury	Aligie	ыу	Daylight	Not Reported	Travolling offalgrit arroad	vornoio in damo	Operating vehicle in erratic, reckless,
							Dark - lighted				careless, negligent or aggressive
58	2019-02-03 Sun	12:43 AM	1	Property damage only	Single vehicle crash	Dry	roadway	Clear	Overtaking/passing	Collision with curb	manner  No improper driving / Disregarded traffic
									Travelling straight ahead /	Collision with motor	signs, signals, road markings / Made an
59	2019-03-12 Tue	9:06 AM	2	2 Non-fatal injury	Angle	Dry	Daylight	Clear	Turning left	vehicle in traffic	improper turn
60	2019-04-30 Tue	10:44 AM	2	1 Non-fatal injury	Angle	Wet	Daylight	Rain	Travelling straight ahead / Turning left	Collision with motor vehicle in traffic	Failed to yield right of way / No improper driving
				, .	Sideswipe, same				Slowing or stopped in traffic /	Collision with motor	
61	2019-05-13 Mon	3:14 PM	2	0 Property damage only	direction	Dry	Daylight	Clear	Changing lanes Travelling straight ahead /	vehicle in traffic Collision with motor	No improper driving / Inattention Failed to yield right of way / No improper
62	2019-05-21 Tue	5:25 PM	2	0 Property damage only	Angle	Dry	Daylight	Clear	Turning left	vehicle in traffic	driving
									<del>-</del> "	0 11: 1: 11: 11	No improper driving / Failed to yield
63	2019-06-08 Sat	4:08 PM	2	1 Non-fatal injury	Anglo	_			Travelling straight ahead /	Collision with other	right of way / Exceeded authorized
	20.0 00 00 00.				Ande	Drv	Daylight	Clear	i urning leπ	movable object	speed limit)
64			-	1 Non-ratal injury	Angle	Dry	Daylight	Clear	Turning left Turning right / Travelling	Collision with motor	speed limit) Failed to yield right of way / No improper
	2019-06-13 Thu	8:43 AM	2	Property damage only	Angle	Dry Wet	Daylight  Daylight	Clear Cloudy / Rain	Turning right / Travelling straight ahead	Collision with motor vehicle in traffic	Failed to yield right of way / No improper driving
65	2019-06-13 Thu 2019-07-01 Mon	8:43 AM 9:45 AM	2	0 Property damage only	Angle	Wet	Daylight		Turning right / Travelling	Collision with motor	Failed to yield right of way / No improper
	2019-07-01 Mon	9:45 AM	2	Property damage only     Non-fatal injury	Angle Angle	Wet Dry	Daylight  Daylight  Dark - lighted	Cloudy / Rain Clear / Cloudy	Turning right / Travelling straight ahead Travelling straight ahead / Entering traffic lane Slowing or stopped in traffic /	Collision with motor vehicle in traffic Collision with motor vehicle in traffic Collision with motor	Failed to yield right of way / No improper driving Failed to yield right of way / Unknown / No improper driving Driving too fast for conditions / No
65 66			2	0 Property damage only	Angle	Wet	Daylight Daylight	Cloudy / Rain	Turning right / Travelling straight ahead Travelling straight ahead / Entering traffic lane	Collision with motor vehicle in traffic Collision with motor vehicle in traffic Collision with motor vehicle in traffic	Failed to yield right of way / No improper driving Failed to yield right of way / Unknown / No improper driving
	2019-07-01 Mon	9:45 AM	2	Property damage only     Non-fatal injury	Angle Angle	Wet Dry	Daylight  Daylight  Dark - lighted	Cloudy / Rain Clear / Cloudy	Turning right / Travelling straight ahead Travelling straight ahead / Entering traffic lane Slowing or stopped in traffic /	Collision with motor vehicle in traffic	Failed to yield right of way / No improper driving Failed to yield right of way / Unknown / No improper driving Driving too fast for conditions / No improper driving No improper driving
66 67	2019-07-01 Mon 2019-07-12 Fri 2019-07-24 Wed	9:45 AM 10:56 PM 4:43 PM	2 2 2 2	<ul><li>0 Property damage only</li><li>1 Non-fatal injury</li><li>0 Property damage only</li><li>1 Non-fatal injury</li></ul>	Angle Angle Rear-end Rear-end	Wet Dry Wet Dry	Daylight Daylight Dark - lighted roadway Daylight	Cloudy / Rain Clear / Cloudy Rain Clear	Turning right / Travelling straight ahead Travelling straight ahead / Entering traffic lane Slowing or stopped in traffic / Travelling straight ahead	Collision with motor vehicle in traffic Collision with motor	Failed to yield right of way / No improper driving Failed to yield right of way / Unknown / No improper driving Driving too fast for conditions / No improper driving No improper driving Failed to yield right of way / No improper
66	2019-07-01 Mon 2019-07-12 Fri	9:45 AM 10:56 PM	2 2 2	<ul><li>0 Property damage only</li><li>1 Non-fatal injury</li><li>0 Property damage only</li></ul>	Angle Angle Rear-end	Wet Dry Wet	Daylight Daylight Dark - lighted roadway	Cloudy / Rain Clear / Cloudy Rain	Turning right / Travelling straight ahead Travelling straight ahead / Entering traffic lane Slowing or stopped in traffic / Travelling straight ahead	Collision with motor vehicle in traffic	Failed to yield right of way / No improper driving Failed to yield right of way / Unknown / No improper driving Driving too fast for conditions / No improper driving No improper driving
66 67	2019-07-01 Mon 2019-07-12 Fri 2019-07-24 Wed	9:45 AM 10:56 PM 4:43 PM	2 2 2 2	<ul><li>0 Property damage only</li><li>1 Non-fatal injury</li><li>0 Property damage only</li><li>1 Non-fatal injury</li></ul>	Angle Angle Rear-end Rear-end	Wet Dry Wet Dry	Daylight Daylight Dark - lighted roadway Daylight	Cloudy / Rain Clear / Cloudy Rain Clear	Turning right / Travelling straight ahead Travelling straight ahead / Entering traffic lane Slowing or stopped in traffic / Travelling straight ahead  Travelling straight ahead  Turning left / Turning right Travelling straight ahead / Turning left	Collision with motor vehicle in traffic	Failed to yield right of way / No improper driving Failed to yield right of way / Unknown / No improper driving Driving too fast for conditions / No improper driving No improper driving Failed to yield right of way / No improper driving No improper driving / Visibility obstructed
66 67 68 69	2019-07-01 Mon 2019-07-12 Fri 2019-07-24 Wed 2019-08-01 Thu 2019-08-08 Thu	9:45 AM 10:56 PM 4:43 PM 1:30 PM 10:06 AM	2 2 2 2 2 2	<ul> <li>0 Property damage only</li> <li>1 Non-fatal injury</li> <li>0 Property damage only</li> <li>1 Non-fatal injury</li> <li>0 Property damage only</li> <li>0 Property damage only</li> <li>0 Property damage only</li> </ul>	Angle Angle Rear-end Rear-end Angle Angle	Wet Dry Wet Dry Dry Dry	Daylight Daylight Dark - lighted roadway  Daylight  Daylight  Daylight	Cloudy / Rain Clear / Cloudy Rain Clear Clear Clear	Turning right / Travelling straight ahead Travelling straight ahead / Entering traffic lane Slowing or stopped in traffic / Travelling straight ahead  Travelling straight ahead  Turning left / Turning right Travelling straight ahead /	Collision with motor vehicle in traffic Collision with motor	Failed to yield right of way / No improper driving Failed to yield right of way / Unknown / No improper driving Driving too fast for conditions / No improper driving No improper driving Failed to yield right of way / No improper driving No improper driving / Visibility
66 67 68	2019-07-01 Mon 2019-07-12 Fri 2019-07-24 Wed 2019-08-01 Thu	9:45 AM 10:56 PM 4:43 PM 1:30 PM	2 2 2 2 2	<ul><li>0 Property damage only</li><li>1 Non-fatal injury</li><li>0 Property damage only</li><li>1 Non-fatal injury</li><li>0 Property damage only</li></ul>	Angle Angle Rear-end Rear-end Angle	Wet Dry Wet Dry Dry	Daylight Daylight Dark - lighted roadway Daylight Daylight	Cloudy / Rain Clear / Cloudy Rain Clear Clear	Turning right / Travelling straight ahead Travelling straight ahead / Entering traffic lane Slowing or stopped in traffic / Travelling straight ahead  Travelling straight ahead  Turning left / Turning right Travelling straight ahead / Turning left Travelling straight ahead / Turning left	Collision with motor vehicle in traffic Collision with motor	Failed to yield right of way / No improper driving Failed to yield right of way / Unknown / No improper driving Driving too fast for conditions / No improper driving No improper driving Failed to yield right of way / No improper driving No improper driving / Visibility obstructed No improper driving / Other improper

72	2019-10-07 Mon	3:37 PM	3	Property damage only	Angle	Dry	Daylight	Clear	Travelling straight ahead	Collision with other movable object / Collision with motor vehicle in traffic	Unknown Inattention / Disregarded traffic signs,
73	2019-10-08 Tue	6:45 AM	2	1 Non-fatal injury	Angle	Dry	Dawn	Clear	Travelling straight ahead / Turning left Travelling straight ahead /	Collision with motor vehicle in traffic Collision with motor	signals, road markings / No improper driving Failed to yield right of way / No improper
74	2019-10-18 Fri	3:24 PM	2	2 Non-fatal injury	Angle	Dry	Daylight	Clear	Turning left	vehicle in traffic	driving
75	2019-10-19 Sat	1:30 PM	2	0 Property damage only	Angle	Dry	Daylight	Clear	Travelling straight ahead / Entering traffic lane	Collision with motor vehicle in traffic	Failed to yield right of way / No improper driving
76	2019-10-22 Tue	11:21 AM	2	0 Property damage only	Angle	Dry	Daylight	Cloudy	Travelling straight ahead / Turning left	Collision with motor vehicle in traffic	No improper driving
					•			•	Slowing or stopped in traffic /	Collision with motor vehicle in traffic	No improper driving / Other improper
77	2019-10-23 Wed	12:40 PM	3	0 Property damage only	Rear-end	Dry	Daylight	Clear	Changing lanes Slowing or stopped in traffic /	Collision with motor	action Unknown / No improper driving /
78	2019-10-26 Sat	9:07 AM	3	0 Property damage only	Rear-end	Dry	Daylight	Clear	Travelling straight ahead Travelling straight ahead /	vehicle in traffic Collision with motor	Inattention
79	2019-11-01 Fri	3:49 PM	2	0 Property damage only	Angle	Dry	Daylight	Clear	Turning left	vehicle in traffic	Not Reported
80	2019-11-05 Tue	4:52 PM	3	1 Non-fatal injury	Angle	Wet	Dark - lighted roadway	Rain	Travelling straight ahead / Turning left / Slowing or stopped in traffic	Collision with motor vehicle in traffic	Failed to yield right of way / No improper driving
81	2019-12-12 Thu	3:42 PM	2	0 Property damage only	Angle	Dry	Daylight	Clear Sleet, hail	Travelling straight ahead / Turning left	Collision with motor vehicle in traffic Collision with light	Not Reported
82	2019-12-17 Tue	9:15 AM	1	1 Non-fatal injury	Single vehicle crash	Ice	Daylight Dark - lighted	(freezing rain or drizzle) / Snow	Slowing or stopped in traffic Travelling straight ahead /	pole or other post/support Collision with motor	No improper driving Failed to yield right of way / No improper
83	2020-01-14 Tue	7:22 PM	2	1 Non-fatal injury	Angle	Wet	roadway	Rain	Turning left	vehicle in traffic	driving
84	2020-02-05 Wed	6:48 AM	2	0 Property damage only	Sideswipe, opposite direction	Dry	Daylight	Cloudy	Travelling straight ahead / Turning left	Collision with motor vehicle in traffic	Failed to yield right of way / No improper driving
										Collision with other movable object /	
85	2020-02-05 Wed	1:58 PM	3	0 Property damage only	Angle	Dry	Daylight	Clear	Travelling straight ahead / Turning left	Collision with motor vehicle in traffic	Failed to yield right of way / No improper driving
86	2020-02-09 Sun	6:40 PM	2	0 Property damage only	Angle	Dry	Dark - lighted roadway	Clear	Turning right / Travelling straight ahead	Collision with motor vehicle in traffic	Unknown
87	2020-02-29 Sat	1:57 PM	2	Property damage only	Angle	Dry	Daylight	Clear	Travelling straight ahead / Turning left	Collision with motor vehicle in traffic	No improper driving / Inattention / Made an improper turn
o,				, , , , ,	Aligio				-	Collision with motor	
88	2020-03-03 Tue	7:30 AM	3	Property damage only	Rear-end	Dry	Daylight	Clear	Slowing or stopped in traffic	vehicle in traffic	No improper driving / Inattention  Exceeded authorized speed limit /
89	2020-03-13 Fri	11:31 PM	1	1 Non-fatal injury	Single vehicle crash	Dry	Dark - lighted roadway	Clear	Turning left	Collision with utility pole	Disregarded traffic signs, signals, road markings
		4.40.004					<b>.</b>		Travelling straight ahead /	Collision with motor	No improper driving / Wrong side or wrong way / Operating vehicle in erratic, reckless, careless, negligent or
90	2020-06-03 Wed	4:42 PM	2	2 Non-fatal injury	Head-on	Dry	Daylight	Clear	Leaving traffic lane Travelling straight ahead /	vehicle in traffic Collision with motor	aggressive manner
91	2020-06-21 Sun	5:31 PM	2	0 Property damage only	Angle	Wet	Daylight	Clear	Turning left	vehicle in traffic	Unknown / No improper driving
92	2020-06-28 Sun	12:07 AM	1	1 Non-fatal injury	Single vehicle crash	Dry	Dark - lighted roadway	Clear	Travelling straight ahead	Collision with other fixed object (wall, building, tunnel, etc.)	Operating vehicle in erratic, reckless, careless, negligent or aggressive manner / Over-correcting/over-steering

93	2020-09-01 Tue	4:57 PM	2	1 Non-fatal injury	Angle	Dry	Daylight	Clear	Travelling straight ahead / Turning left	Collision with motor vehicle in traffic	Failed to yield right of way / No improper driving
94	2020-09-08 Tue	8:01 AM	2	Property damage only	Angle	Dry	Daylight	Clear	Slowing or stopped in traffic / Turning left	Collision with motor vehicle in traffic	No improper driving / Visibility obstructed
95	2020-09-26 Sat	12:07 PM	2	1 Non-fatal injury	Angle	Dry	Daylight	Clear	Travelling straight ahead	Collision with motor vehicle in traffic	Disregarded traffic signs, signals, road markings / No improper driving
96	2020-11-28 Sat	11:17 AM	3	3 Non-fatal injury	Angle	Dry	Daylight	Clear	Travelling straight ahead / Turning left / Slowing or stopped in traffic	Collision with motor vehicle in traffic	No improper driving / Disregarded traffic signs, signals, road markings / Failed to yield right of way
	2020 11 20 Gat	11.17 (10)	Ü	o Hon latar injury	7 ti 1910	Diy		Olodi	Travelling straight ahead /	Collision with motor	No improper driving / Visibility
97	2020-12-10 Thu	8:07 AM	2	0 Property damage only	Angle	Dry	Daylight	Clear	Entering traffic lane	vehicle in traffic	obstructed / Failed to yield right of way

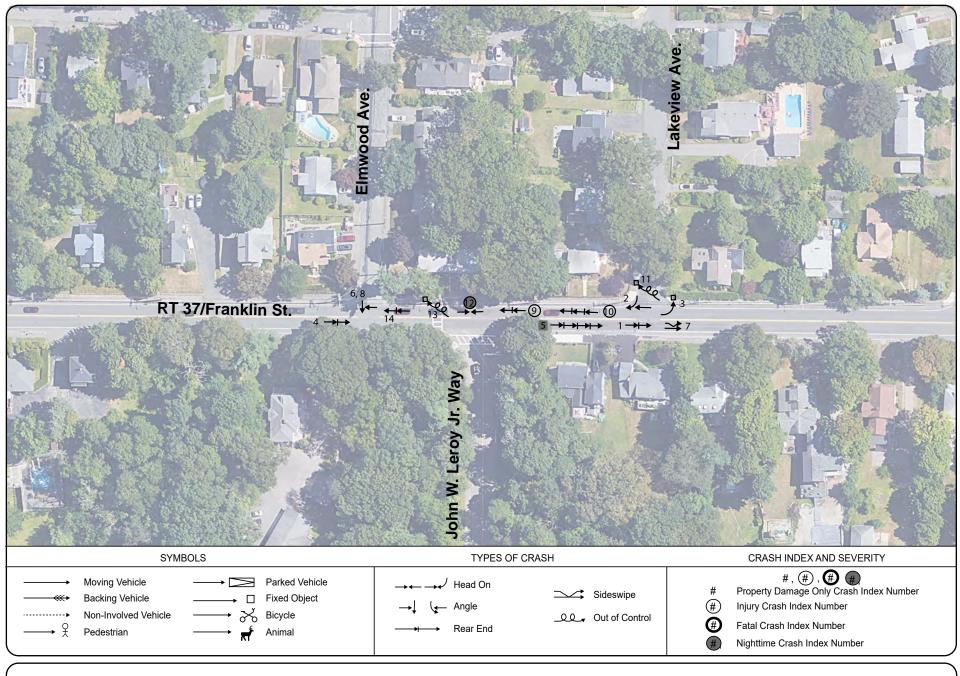






FIGURE 8
Collision Diagram: RT 37/Franklin St. at John W. Leroy Jr. Way
Police Crash Reports 2016-20

### Route 37 at Leroy Way Crash Data Lookup MassDOT Crash Data 2016-2020

						Road Surface	Ambient Light	Weather			
Index	Crash Date	Day Time	Peak Hour # Veh # Injured	Crash Severity	Manner of Collision	Conditions	Conditions	Conditions	Vehicle Actions Prior Crash	Most Harmful Event	Driver Contributing Code
	0047.00.07	T 740 414		0.5			5	01 1 15 :	Travelling straight ahead /	Collision with motor vehicle in traffic	Followed too closely / Unknown /
1	2017-03-07	Tue 7:19 AM	2	0 Property damage only	Rear-end	Wet	Daylight	Cloudy / Rain	Slowing or stopped in traffic  Travelling straight ahead /	Collision with motor	No improper driving  No improper driving / Made an
2	2017-05-06	Sat 1:51 PM	2	0 Property damage only	Angle	Wet	Daylight	Cloudy / Rain	Turning right	vehicle in traffic	improper turn
2	2017-03-00	Sal I.JI FIVI	2	o Froperty damage only	Aligie	vvei	Daylight	Cloudy / Naiii	ranning right	Collision with motor	Over-correcting/over-steering /
3	2017-05-17	Wed 7:12 PM	1	0 Property damage only	Single vehicle crash	Dry	Daylight	Clear	Turning left	vehicle in traffic	Inattention
-			·	· · · · · · · · · · · · · · · · · · ·	<b>g</b>	,	,g		Travelling straight ahead /	Collision with motor	
4	2017-06-01	Thu 9:28 AM	2	0 Property damage only	Rear-end	Dry	Daylight	Clear	Slowing or stopped in traffic	vehicle in traffic	No improper driving
							Dark - lighted		Travelling straight ahead /	Collision with other	
5	2017-11-12	Sun 6:14 PM	4	0 Property damage only	Rear-end	Dry	roadway	Clear	Slowing or stopped in traffic	movable object	No improper driving / Unknown
									Travelling straight ahead /	Collision with motor	
6	2018-01-18	Thu 6:56 AM	2	0 Property damage only	Angle	Wet	Daylight	Cloudy / Clear	Slowing or stopped in traffic	vehicle in traffic	No improper driving / Unknown
-	0040 40 44	O 0.47 DM	0	0 D	Sideswipe, same direction	D	David alak	01	Turning left / Travelling straight ahead	Collision with motor vehicle in traffic	University
/	2018-10-14	Sun 3:17 PM	2	0 Property damage only	direction	Dry	Daylight	Clear	Turning left / Travelling straight	Collision with motor	Unknown  No improper driving / Failed to yield
8	2019-05-31	Fri 5:17 PM	2	0 Property damage only	Angle	Dry	Daylight	Clear	ahead	vehicle in traffic	right of way
· ·	2010-00-01	1 11 0.17 1 W	2	o i roperty damage omy	Augio	Diy	Dayiigiit	Olcai	Travelling straight ahead /	Collision with other	
9	2019-06-19	Wed 2:45 PM	2	2 Non-fatal injury	Rear-end	Dry	Daylight	Clear	Slowing or stopped in traffic	movable object	Inattention / No improper driving
				, ,		•	, 0		Travelling straight ahead /	Collision with motor	Followed too closely / Inattention /
10	2019-07-02	Tue 10:49 AM	3	1 Non-fatal injury	Rear-end	Dry	Daylight	Cloudy	Slowing or stopped in traffic	vehicle in traffic	No improper driving
											Swerving or avoiding due to wind,
										Collision with utility	slippery surface, vehicle, object,
11	2019-09-15	Sun 1:06 PM	1	0 Property damage only	Single vehicle crash	Dry	Daylight	Clear	Travelling straight ahead	pole	non-motorist in roadway, etc.
40	0040 40 04	O C-05 DM	0	0 No f-4-1 into-	Hand on	0	Dark - lighted roadway	0	Tourselling or attractionly to be and	Collision with motor vehicle in traffic	Followed too closely / Driving too fast for conditions
12	2019-12-01	Sun 6:05 PM	2	2 Non-fatal injury	Head-on	Snow	Toauway	Snow	Travelling straight ahead	Collision with motor	last for conditions
13	2020-02-20	Thu 4:20 PM	1	0 Property damage only	Single vehicle crash	Drv	Daylight	Clear	Travelling straight ahead	vehicle in traffic	Not reported
13	2020-02 <b>-</b> 20	1110 T.201 W	•	o i roporty damage only	onigio vonicio ciasti	Diy	Dayligit	Oldai	Travelling straight ahead /	Collision with motor	No improper driving / Other
14	2020-05-14	Thu 12:54 PM	2	0 Property damage only	Rear-end	Dry	Daylight	Clear	Turning right	vehicle in traffic	improper action
				, , 5,		,	, 5				







FIGURE 10
Collision Diagram: RT 37/Washington St. at
Pond St. and Frederick Rd.
Police Crash Reports 2016-20

Route 37 Priority Corridor Study Town of Braintree

#### Route 37 at Pond St./Frederick St Crash Data Lookup MassDOT Crash Data 2016-2020

Index	Crash Date	Day	Time	Peak Hour # Veh	# Injured	Crash Severity	Manner of Collision	Road Surface Conditions	Ambient Light Conditions	Weather Conditions	Vehicle Actions Prior Crash Slowing or stopped in traffic /	Most Harmful Event Collision with motor	Driver Contributing Code
1	2017-02-15		Wed 2:16 PM		2	1 Non-fatal injury	Rear-end	Dry	Daylight	Cloudy	Travelling straight ahead	vehicle in traffic	No improper driving No improper driving / Disregarded
2	2017-12-21		Thu 10:54 AM		2	0 Property damage only	Angle	Dry	Daylight Dark - lighted	Clear	Travelling straight ahead Travelling straight ahead /	Collision with motor vehicle in traffic Collision with motor	traffic signs, signals, road markings / Inattention
3	2018-05-10	1	Thu 9:24 PM		2	2 Non-fatal injury	Angle	Dry	roadway	Clear	Turning left	vehicle in traffic	No improper driving Swerving or avoiding due to wind,
									Dark - lighted			Collision with	slippery surface, vehicle, object, non-motorist in roadway, etc. / Over
4	2018-05-20		Sun 1:12 AM		1	0 Property damage only	Single vehicle crash	Wet	roadway	Rain	Turning left Entering traffic lane /	embankment Collision with motor	correcting/over-steering  No improper driving / Failed to yield
5	2018-08-31		Fri 11:46 AM		2	0 Property damage only	Angle	Dry	Daylight	Clear	Travelling straight ahead	vehicle in traffic	right of way  Operating vehicle in erratic, reckless, careless, negligent or
6	2018-09-07		Fri 7:13 AM		3	2 Non-fatal injury	Angle	Wet	Daylight	Cloudy / Rain	Changing lanes / Slowing or stopped in traffic / Turning left	Collision with motor vehicle in traffic	aggressive manner / No improper driving Failure to keep in proper lane or
7	2019-02-27		Wed 3:52 PM		2	1 Non-fatal injury	Angle	Dry	Daylight	Clear	Turning left / Slowing or stopped in traffic	Collision with motor vehicle in traffic	running off road / No improper driving Failure to keep in proper lane or
8	2019-05-03	i	Fri 11:26 AM		4	2 Non-fatal injury	Rear-end	Dry	Daylight	Cloudy	Slowing or stopped in traffic / Travelling straight ahead Slowing or stopped in traffic /	Collision with motor vehicle in traffic Collision with motor	running off road / No improper driving
9	2019-11-20		Wed 8:31 AM		2	0 Property damage only	Rear-end	Wet	Daylight	Cloudy / Rain	Turning right	vehicle in traffic Collision with motor	No improper driving / Inattention
10	2019-12-11		Wed 7:17 AM		2	0 Property damage only	Angle Sideswipe, opposite	Snow	Daylight	Snow / Cloudy	Travelling straight ahead / Turning left Travelling straight ahead /	vehicle in traffic Collision with motor	No improper driving / Failed to yield right of way
11	2020-06-19	1	Fri 2:29 PM		2	0 Property damage only	direction	Dry	Daylight Dark - lighted	Clear	Turning left	vehicle in traffic Collision with motor	No improper driving / Inattention
12	2020-12-29	ı	Tue 9:32 PM		2	0 Property damage only	Rear-end	Dry	roadway	Clear	Travelling straight ahead	vehicle in traffic	Unknown

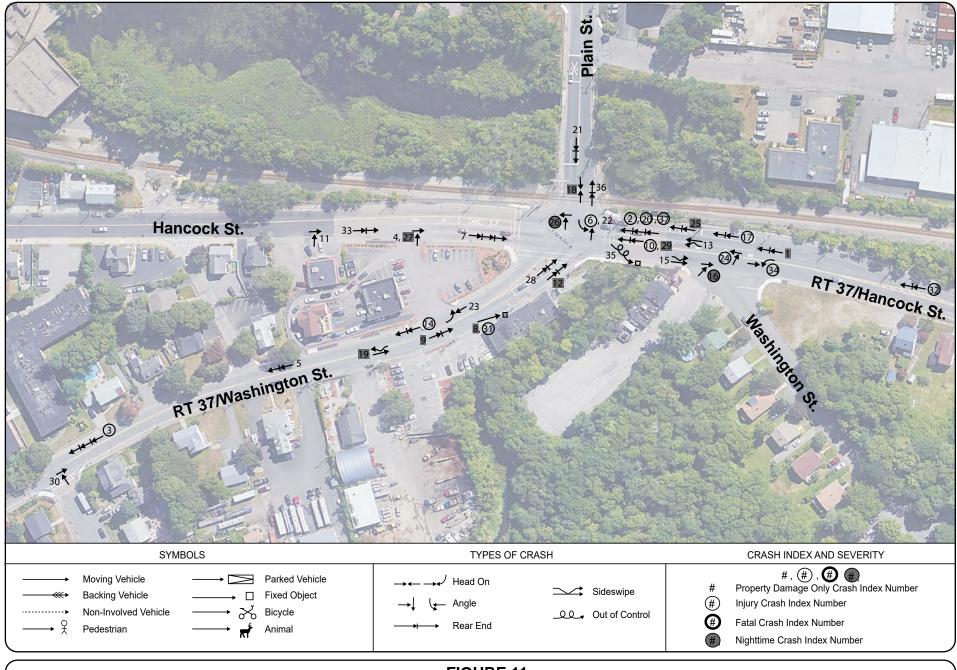




FIGURE 11
Collision Diagram: RT 37/Washington St. at
Hancock St. and Plain St.
Police Crash Reports 2016-20

Route 37 Priority Corridor Study Town of Braintree

### Route 37 at Plain St and Hancock St. Crash Data Lookup MassDOT Crash Data 2016-2020

					Manner of	Road Surface	Ambient Light	Weather			
Index	Crash Date D	ay Time	Peak Hour # Veh # In	jured Crash Severity	Collision	Conditions	Conditions  Dark - lighted	Conditions	Vehicle Actions Prior Crash Slowing or stopped in traffic /	Most Harmful Event Collision with motor vehicle	Driver Contributing Code
1	01/06/2016	Wed 5:42 PM	2	0 Property damage only	Rear-end	Dry	roadway	Clear	Travelling straight ahead	in traffic	No improper driving / Unknown
2	02/04/2016	Thu 6:56 AM	3	1 Non-fatal injury	Rear-end	Wet	Daylight	Rain	Slowing or stopped in traffic / Travelling straight ahead	Collision with motor vehicle in traffic	No improper driving / Followed too closely
•	04/04/0040	TI 40.00 ANA	•	0.11	Б	5	D 11.1		T	Collision with motor vehicle in traffic	No improper driving / Inattention / Distracted
3	04/21/2016	Thu 10:26 AM	3	2 Non-fatal injury	Rear-end	Dry	Daylight	Clear / Cloudy	Travelling straight ahead Travelling straight ahead /	Collision with motor vehicle	No improper driving / Failed to
4	06/30/2016	Thu 8:43 AM	2	0 Property damage only	Angle	Dry	Daylight	Not reported	Turning left Slowing or stopped in traffic /	in traffic Collision with motor vehicle	yield right of way
5	07/18/2016	Mon 1:06 PM	2	0 Property damage only	Rear-end	Dry	Daylight	Clear	Travelling straight ahead	in traffic	No improper driving
6	09/06/2016	Tue 3:13 PM	2	2 Non-fatal injury	Angle	Dry	Daylight	Clear	Travelling straight ahead / Turning left	Collision with motor vehicle in traffic	No improper driving / Failed to yield right of way
7	09/14/2016	Wed 4:39 PM	3	0 Property damage only	Rear-end	Dry	Daylight	Cloudy	Slowing or stopped in traffic / Making U-turn	Collision with motor vehicle in traffic	No improper driving / Made an improper turn / Illness
•			3		Single vehicle		Dark - lighted	•	-		
8	11/06/2016	Sun 9:04 PM	1	Property damage only	crash	Dry	roadway Dark - lighted	Clear	Travelling straight ahead Slowing or stopped in traffic /	Collision with utility pole Collision with motor vehicle	No improper driving  No improper driving / Inattention /
9	01/26/2017	Thu 5:52 PM	2	0 Property damage only	Rear-end	Wet	roadway	Cloudy / Rain	Travelling straight ahead	in traffic Collision with motor vehicle	Distracted
10	03/05/2017	Sun 2:33 PM	2	3 Non-fatal injury	Rear-end	Dry	Daylight	Clear	Travelling straight ahead	in traffic	No improper driving / Inattention
11	03/17/2017	Fri 12:26 PM	2	Property damage only	Angle	Dry	Daylight	Clear / Cloudy	Travelling straight ahead / Turning left	Collision with motor vehicle in traffic	No improper driving / Inattention / Unknown
				1 7 3 7	3			,			No improper driving / Inattention /
12	03/20/2017	Mon 10:34 PM	2	0 Property damage only	Rear-end	Sand, mud, dirt oil, gravel	, Dark - lighted roadway	Clear	Slowing or stopped in traffic / Travelling straight ahead	Collision with motor vehicle in traffic	Disregarded traffic signs, signals, road markings
12	03/20/2017	MOIT 10.34 PM	2	o Property damage only	Sideswipe, same	on, graver	Toddway	Clear	Changing lanes / Travelling	Collision with motor vehicle	Inattention / Failed to yield right
13	04/23/2017	Sun 4:47 PM	2	0 Property damage only	direction	Dry	Daylight	Clear	straight ahead Slowing or stopped in traffic /	in traffic Collision with motor vehicle	of way / No improper driving
14	05/09/2017	Tue 6:09 AM	2	1 Non-fatal injury	Rear-end	Dry	Daylight	Clear	Entering traffic lane	in traffic	No improper driving
15	07/01/2017	Sat 6:57 AM	2	0 Property damage only	Sideswipe, same direction	Dry	Daylight	Clear	Travelling straight ahead	Collision with motor vehicle in traffic	No improper driving
							Dark - lighted		Travelling straight ahead /	Collision with motor vehicle	
16	09/05/2017	Tue 6:58 PM	2	1 Non-fatal injury	Angle	Dry	roadway	Clear	Turning left	in traffic Collision with motor vehicle	No improper driving No improper driving /Distracted /
17	09/20/2017	Wed 7:43 AM	2	1 Non-fatal injury	Rear-end	Wet	Daylight	Rain	Slowing or stopped in traffic	in traffic	Followed too closely
											No improper driving / Operating vehicle in erratic, reckless,
							Dark - lighted		Slowing or stopped in traffic /	Collision with motor vehicle	careless, negligent or aggressive manner / Disregarded traffic
18	11/17/2017	Fri 5:25 PM	2	0 Property damage only	Head-on	Dry	roadway	Clear	Overtaking/passing	in traffic	signs, signals, road markings
19	11/22/2017	Wed 6:21 PM	2	0 Property damage only	Sideswipe, opposite direction	Wet	Dark - lighted roadway	Clear	Travelling straight ahead	Collision with motor vehicle in traffic	No improper driving
20	03/29/2018	Thu 11:19 AM	3	1 Non-fatal injury	Rear-end	Dry	Daylight	Clear	Slowing or stopped in traffic	Collision with motor vehicle in traffic	No improper driving
										Collision with motor vehicle	
21	05/29/2018	Tue 6:00 PM	2	Property damage only	Rear-end	Dry	Daylight	Clear	Turning left Travelling straight ahead /	in traffic Collision with motor vehicle	Followed too closely No improper driving / Failed to
22	06/05/2018	Tue 8:44 AM	2	0 Property damage only	Angle	Dry	Daylight	Cloudy	Turning left	in traffic	yield right of way

### Route 37 at Plain St and Hancock St. Crash Data Lookup MassDOT Crash Data 2016-2020

23	07/09/2018	Mon 7:31 PM	2	Property damage only	Angle	Dry	Daylight	Clear	Travelling straight ahead / Turning left	Collision with motor vehicle in traffic	Failed to yield right of way / Operating vehicle in erratic, reckless, careless, negligent or aggressive manner / Exceeded authorized speed limit
					· ·	•			Travalling straight shood /	Callinian with martan vahiala	No improper driving / Failed to
24	09/19/2018	Wed 9:50 AM	2	1 Non-fatal injury	Angle	Wet	Daylight	Cloudy / Rain	Travelling straight ahead / Entering traffic lane	Collision with motor vehicle in traffic	yield right of way / Visibility obstructed
							Dark - lighted			Collision with motor vehicle	
25	12/18/2018	Tue 5:37 AM	2	0 Property damage only	Rear-end	Ice	roadway Dark - lighted	Clear	Travelling straight ahead	in traffic Collision with motor vehicle	Not reported
26	01/26/2019	Sat 10:41 PM	2	2 Non-fatal injury	Angle	Dry	roadway	Clear	Travelling straight ahead	in traffic	No improper driving / Unknown
					· ·	•	Dark - lighted		Backing / Slowing or stopped in	Collision with motor vehicle	
27	03/06/2019	Wed 2:17 AM	2	0 Property damage only	Angle	Dry	roadway	Clear	traffic	in traffic	Inattention / No improper driving
									Slowing or stopped in traffic /	Collision with motor vehicle	
28	05/23/2019	Thu 7:49 AM	2	0 Property damage only	Rear-end	Dry	Daylight	Clear	Travelling straight ahead	in traffic	Inattention / No improper driving
						-	Dark - lighted		Slowing or stopped in traffic /	Collision with motor vehicle	
29	06/26/2019	Wed 1:47 AM	2	0 Not Reported	Rear-end	Wet	roadway	Rain	Travelling straight ahead	in traffic	No improper driving / Unknown
				•					Travelling straight ahead /	Collision with motor vehicle	
30	06/28/2019	Fri 6:59 PM	2	0 Property damage only	Angle	Dry	Daylight	Clear	Turning left	in traffic	Unknown
				. , , , ,	Single vehicle	·	, 0			Collision with motor vehicle	Inattention / Failure to keep in
31	10/10/2019	Thu 2:52 PM	1	3 Non-fatal injury	crash	Dry	Daylight	Cloudy / Rain	Travelling straight ahead	in traffic	proper lane or running off road
				, ,		,	, 3	- <b>,</b> .	3 3	Collision with motor vehicle	
32	10/12/2019	Sat 12:33 PM	3	4 Non-fatal injury	Rear-end	Wet	Daylight	Rain	Slowing or stopped in traffic	in traffic	No improper driving / Unknown
				, ,			, 3		Travelling straight ahead /	Collision with motor vehicle	No improper driving / Failed to
33	06/16/2020	Tue 5:10 PM	2	0 Property damage only	Rear-end	Dry	Daylight	Clear	Turning left	in traffic	yield right of way
				, , , , ,		,	, 3				No improper driving / Failure to
									Slowing or stopped in traffic /	Collision with motor vehicle	keep in proper lane or running off
34	06/24/2020	Wed 1:23 PM	2	3 Non-fatal injury	Angle	Dry	Daylight	Clear	Travelling straight ahead	in traffic	road
				, ,	Single vehicle	·	, 0				
35	11/30/2020	Mon 2:00 PM	1	0 Property damage only	crash	Wet	Daylight	Rain / Cloudy	Turning left	Collision with curb	Over-correcting/over-steering
				. , , , ,			, 0	•	Turning left / Slowing or	Collision with motor vehicle	No improper driving / Followed
36	12/03/2020	Thu 12:18 PM	2	0 Property damage only	Rear-end	Dry	Daylight	Clear	stopped in traffic	in traffic	too closely
				. , , ,		•	, 0			Collision with other movable	
37	12/21/2020	Mon 8:24 AM	3	1 Non-fatal injury	Rear-end	Wet	Daylight	Cloudy	Slowing or stopped in traffic	object	No improper driving

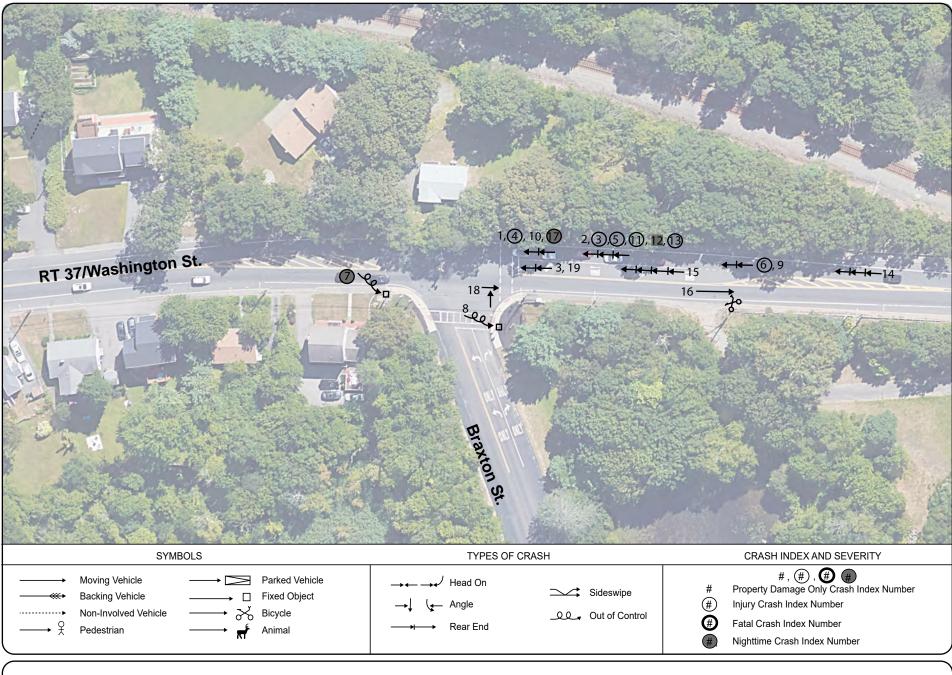




FIGURE 12 Collision Diagram: RT 37/Washington St. at Braxton St. Police Crash Reports 2016-20

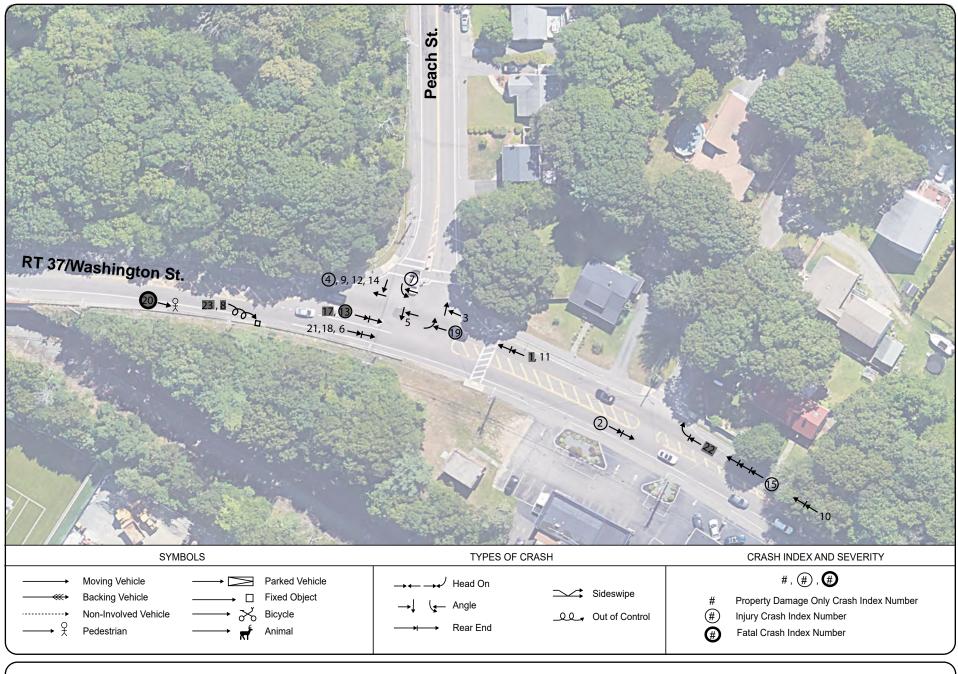




FIGURE 13 Collision Diagram: RT 37/Washington St. at Peach St. Police Crash Reports 2016-20

#### Route 37 at Peach St Crash Lookup Table MassDOT Crash Data 2016-2020

						Max Injury Severity			Light		Road Surface		Weather
Index	Crash Nu	mber Crash Date	Crash Severity	Crash Time	Crash Year		Driver Contributing Circumstances (All Drivers)	Driver Distracted By (All Vehicles)		Manner of Collision		Vehicle Actions Prior to Crash (All Vehicles)	Conditions
			Property damage only					D1: External distraction (outside				V1: Travelling straight ahead / V2: Travelling	
	1 4:	132160 01/08/201		7:24 AM	2016	No injury	D1: (Inattention) / D2: (No improper driving)	the vehicle) / D2: Not Distracted	Dawn	Rear-end	Dry	straight ahead	Cloudy
			, ,			, ,		D1: Other activity (searching,			,	·	,
						Non-fatal injury -	D1: (Distracted), (Distracted) / D2: (No improper	eating, personal hygiene, etc.) /					
	2 4	323206 02/08/201	7 Non-fatal injury	12:05 PM	2017	Possible	driving),(No improper driving)	D2: Not Distracted	Daylight	Rear-end	Dry	V1: Travelling straight ahead / V2: Parked	Clear/Clear
			Property damage only				D1: (No improper driving) / D2: (No improper						Snow/Sleet, hail (freezing rain or
	3 4	337757 03/14/201		2:48 PM	2017	No injury	driving)		Daylight	Angle	Snow	V1: Making U-turn / V2: Travelling straight ahead	
	J 4.	337737 03/14/201	/ (none injured)	2.401101	2017	Non-fatal injury -	unving,		Daylight	Aligic	SHOW	v1. Waking O-turn / v2. Havening straight ahead	unzziej
	4 4	344026 03/29/201	7 Non-fatal injury	4:24 PM	2017	Possible	D2: (Failed to yield right of way)	D1: Not Distracted	Daylight	Angle	Dry	V1: Travelling straight ahead / V2: Turning left	Clear
			Property damage only				D1: (No improper driving),(No improper driving) /	D1: Not Distracted / D2: Not					
	5 4	345055 03/31/201		7:16 AM	2017	No injury	D2: (No improper driving),(No improper driving)	Distracted	Daylight	Angle	Dry	V1: Travelling straight ahead / V2: Turning left	Clear/Clear
	6 4:	70020 00/20/201	Property damage only		2017	Na iai	D1: (No improper driving), (No improper driving) /	D1: Not Distracted / D2: Not	Davidaha	Dana and	14/	V1: Slowing or stopped in traffic / V2: Travelling	Claudu/Claudu
	b 4.	379838 06/20/201	/ (none injurea)	7:42 AM	2017	No injury Non-fatal injury -	D2: (No improper driving), (No improper driving) D1: (Exceeded authorized speed limit), (No	Distracted D1: Not Distracted / D2: Not	Daylight	Rear-end	Wet	straight ahead	Cloudy/Cloudy
	7 4	452296 11/12/201	7 Non-fatal injury	7:53 AM	2017		improper driving) / D2: (Failed to yield right of	Distracted	Daylight	Angle	Dry	V1: Travelling straight ahead / V2: Turning left	Clear
									/8		,		
			Property damage only				D1: (Failure to keep in proper lane or running off		Dark - lighted				
	8 4	479610 01/05/201	8 (none injured)	9:19 PM	2018	No injury	road)		roadway	Single vehicle crash	Snow	V1: Travelling straight ahead	Clear
	9 4	550438 06/08/201	Property damage only	7:01 AM	2018	No injury	D1: (No improper driving)		Daylight	Angle	Dry	V1: Travelling straight ahead / V2: Turning right	Clear
	J 4.	330438 00/08/201	o (none injureu)	7.01 AIVI	2010	NO IIIJUIY	D1. (No improper unving)		Daylight	Aligie	ыу	vi. Haveiling straight ahead / vz. ruming right	Clear
			Property damage only				D1: (No improper driving) / D2: (Exceeded	D1: Not Distracted / D2: Not				V1: Slowing or stopped in traffic / V2: Travelling	
	10 4	502322 09/28/201	8 (none injured)	7:44 AM	2018	No injury	authorized speed limit)	Distracted	Daylight	Rear-end	Wet	straight ahead	Rain
			Property damage only				D1: (No improper driving) / D2: (Other improper					V1: Slowing or stopped in traffic / V2: Slowing or	
	11 4	521866 11/14/201		8:45 AM	2018	No injury	action)	D1: Not Distracted / D2: Not	Daylight	Rear-end	Dry	stopped in traffic	Clear
	12 4	701748 04/09/201	Property damage only	1:34 PM	2019	No Apparent Injury (O)	D1: (No improper driving), (No improper driving) / D2: (No improper driving), (No improper driving)	Distracted / DZ: NOT	Daylight	Angle	Dry	V1: Travelling straight ahead / V2: Turning left	Clear/Clear
	12 4	701740 04/03/201	5 (none injureu)	1.54 1 141	2013	Suspected Minor	D1: (No improper driving),(No improper driving) /	D1: Not Distracted / D2: Not	Dark - lighted	Aligic	Diy	V1: Slowing or stopped in traffic / V2: Travelling	Cical/Cical
	13 4	599773 05/12/201	9 Non-fatal injury	6:45 PM	2019	Injury (B)	D2: (No improper driving),(No improper driving)	Distracted	roadway	Rear-end	Wet	straight ahead	Rain/Cloudy
			Property damage only			No Apparent Injury							
	14 4	748626 09/12/201	9 (none injured)	2:29 PM	2019	(0)	D1: (Unknown) / D2: (Unknown)		Daylight	Angle	Wet	V1: Travelling straight ahead / V2: Turning left	Rain
							D1: (No improper driving),(No improper driving) /	D1: Not Distracted / D3: Not				V1: Slowing or stopped in traffic / V2: Slowing or	
	15 4	816155 02/11/202	0 Non-fatal injury	7:57 AM	2020	Possible Injury (C)	D3: (No improper driving),(No improper driving)	Distracted	Daylight	Rear-end	Wet	stopped in traffic / V3: Travelling straight ahead	Rain
						Non-fatal injury -							
	16 4	182677 04/30/2016		5:12 PM	2016	Possible	(		Daylight	Single vehicle crash	Dry	V1: Turning left	Clear
	17 4	187553 05/07/2016	Property damage only	7:59 PM	2016	Ma ini	D1: (No improper driving), (No improper driving) / D2: (Unknown), (Unknown)		Dark - lighted roadway	Rear-end	Wet	V1: Slowing or stopped in traffic / V2: Travelling straight ahead	Cloudy/Rain
	1/ 4	18/333 03/07/2010	Property damage only		2010	No injury	D1: (No improper driving) / D2: (No improper		Toduway	Real-ellu	wet	V1: Slowing or stopped in traffic / V2: Travelling	Cloudy/ Kalli
	18 4	394310 07/22/2017		2:43 PM	2017	No injury	driving)		Daylight	Rear-end	Dry	straight ahead	Clear/Clear
							D1: (Inattention),(Disregarded traffic signs, signals,					·	
						Non-fatal injury -	road markings) / D2: (No improper driving),(No						
	19 4	513841 03/14/2018	Non-fatal injury	12:25 PM	2018	Possible	improper driving)		Daylight	Angle	Dry	V1: Travelling straight ahead / V2: Turning left	Clear/Cloudy
	20 4	546032 12/15/2018	Eatal injury	12:50 AM	2018	Eatal injury (V)	D1: (Failure to keep in proper lane or running off		Dark - lighted	Single vehicle cook	Wot	V1: Travelling straight ahead	Claudy
	20 4	D+0U3Z 1Z/13/2018	Property damage only		2018	Fatal injury (K)	road)		roadway	Single vehicle crash	wet	V1: Iravelling straight anead V1: Slowing or stopped in traffic / V2: Travelling	Cloudy
	21 4	568901 02/27/2019		8:29 AM	2019	No injury			Daylight	Rear-end	Dry	straight ahead	Clear/Clear
			Property damage only			, ,		D1: (Inattention) / D2: (No	Dark - lighted		,	•	.,
	22 4	267304 10/21/2016	(none injured)	6:39 PM	2016	No injury		improper driving)	roadway	Rear-end	Wet	V1: Travelling straight ahead / V2: Turning right	Rain
							D1: (Swerving or avoiding due to wind, slippery						
	23 4:	22750 00/27/204	Property damage only		2016	No ini	surface, vehicle, object, non-motorist in roadway,	D1. Net Distrested	Dark - lighted	Anala	Deve	Va. Tancelling straight about	Class/Class
	25 4.	237750 08/27/201	o (none injurea)	5:15 AM	2016	No injury	e),(Inattention)	D1: Not Distracted	roadway	Angle	Dry	V1: Travelling straight ahead	Clear/Clear

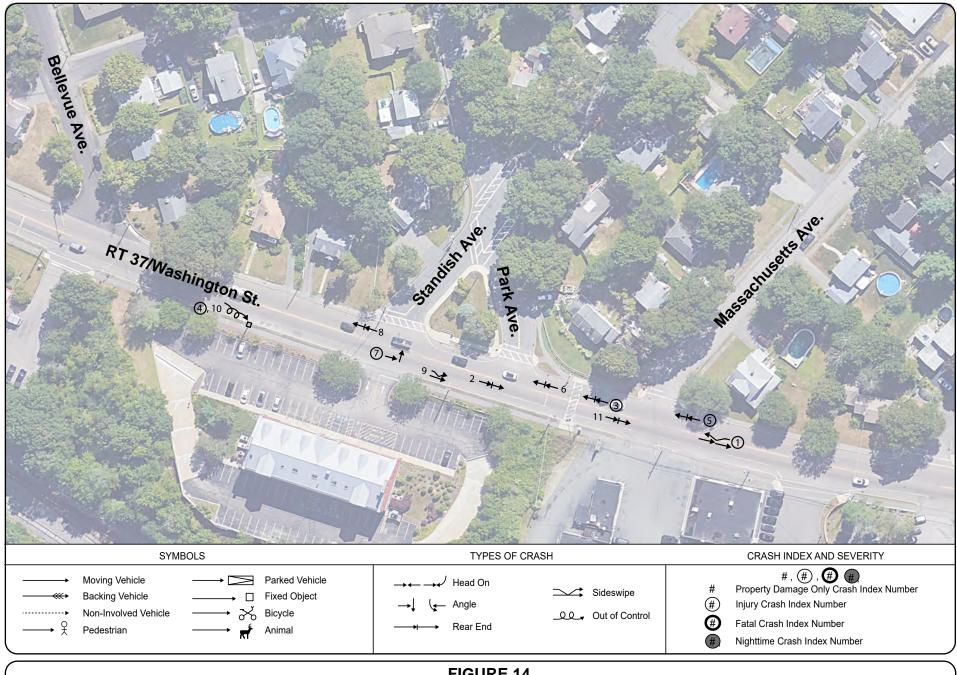




FIGURE 14
Collision Diagram: RT 37/Washington St. at
Standish Ave. and Park Ave.
Police Crash Reports 2016-20